

Employment Bulletin

Issue No. 09 (New Format)

February 2020

Claimant Key Facts (monthly)

- Increase of 1,150 on previous month.
- > Jobless total now at 23,680.
- Claimant count rates in February 2020 (residence based):
 - o United Kingdom 3.00%
 - o East Midlands 2.70%
 - Nottinghamshire 3.55%
 - Notts County 2.60%
 - o City **4.50%**.

Employment Key Facts* (Oct 2018-Sep 2019)

- ➤ Economically active people 418,800.
- ➤ Total in employment 400,800.
- ➤ Increase of **9,600** on previous period**.
- ➤ In employment employees: 344,700.
- In employment self-employed: **55,300**.
- Total unemployed 18,000.
 - * Figures do not include Nottingham City. ** Figures are for rolling 4 guarters.

Claimant Counts

As of February 2020, the Claimant Count for the Nottinghamshire region is 1,150 higher than it was a month ago. This represents a rate of change of 5.10% over the month, which, in comparison to the East Midlands region, is 0.14% higher.

For the City of Nottingham, there is now a total of 10,385 claimants. In comparison, the County has 13,295, which is made up of 7,675 males and 5,620 females, a split of 57.73% to 42.27%.

The claimant count also increased in all seven Local Authority **Districts** in the region, over the month. The largest increase figure wise was in Mansfield, which saw a rise of 155 individuals, equalling a change of 7.09%. This is followed by Newark and Sherwood with an increase of 125 individuals, or 7.44%, and Gedling and Ashfield, both of which increased by 115 claimants (6.55% and 4.57% respectively).

Of the smaller increases, Bassetlaw rose by 60 individuals (3.05%), whilst the smallest increase was Rushcliffe, which saw a rise of only 30 individuals. Percentage wise, this represents a change of 2.97%.

Across the Districts gender wise, Ashfield has the greatest number of claimants with 2,630. This is broken down by 1,085 females and 1,545 males. The lowest is Rushcliffe with 1,035 claimants, made up of 440 females and 595 males.

As for the **Parliamentary Constituencies**, claimants increased in all eight during February. The largest was in Mansfield, with a rise of 155 over the previous month, representing a 7.09% growth. This is followed by Sherwood, which increased its claimant numbers by 110, or 7.24%.

Of the smaller increases, Broxtowe increased by only 45 individuals (3.66%), whilst the smallest increase occurred in Rushcliffe, which saw a rise of 20 individuals, equalling 2.29%.

Compared to a year ago, the rates of change across Parliamentary Constituencies range from 11.11% in Bassetlaw, to 58.41% in Rushcliffe. The average rate of change across all eight areas is 38.21%.

Additionally, against the previous month, all four of the TTWA's have increased their claimant numbers. Nottingham saw the largest growth, growing by 795 individuals, or 4.57%. This is followed by Lincoln, which increased by 350 claimants (5.65%), and Mansfield, which increased by 345 (6.14%).

The lowest growth over the month was in Worksop and Retford, where an increase of 50 claimants was seen, equalling a rise of 2.36%.

Of the Nottinghamshire Wards, Oak Tree, which is within the Mansfield district, continues to have the highest percentile of claimants with 163 individuals, representing 8.40% of its 16-64 workforce population.

Comparatively, Tollerton, within the Rushcliffe district, has the lowest rate. Here there are only 5 claimants, or 0.20% of its 16-64 workforce population.

Employment Counts

Due to the employment figures being updated on a quarterly basis, these remain unchanged for February 2020.

For narrative pertaining to the latest employment figures, please see the **December** edition of the Employment Bulletin (visuals still included below).

For general enquires – chris.williams@nottscc.gov.uk. For previous editions – ross.scott@nottscc.gov.uk.

Claimant Counts

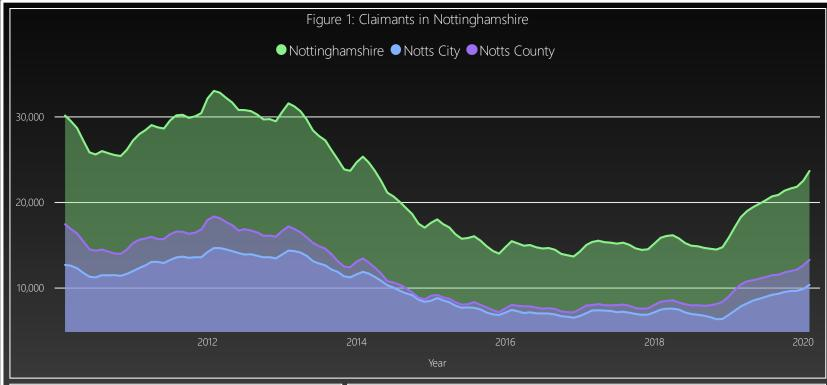


Figure 3: Claimants by Sex in Notts County

● Female ● Male

5945 5885





Increase of 1150 on previous month

Jobless total now at 23680

Claimant count rates in February 2020 (residence based);

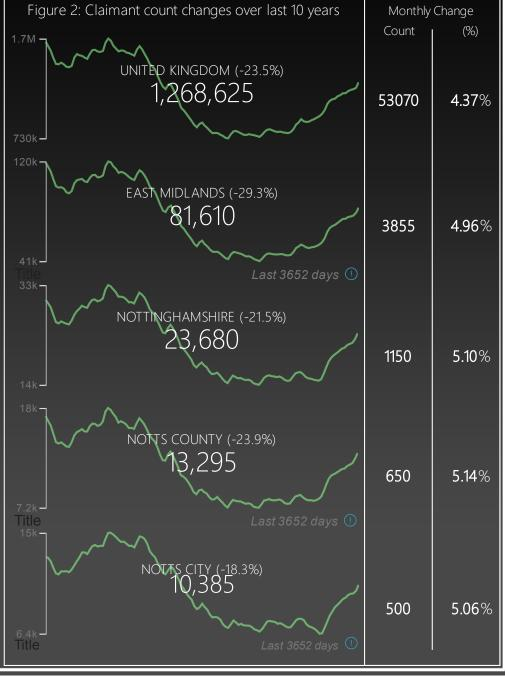
United Kingdom 3.00%

East Midlands 2.70%

Nottinghamshire 3.55 %

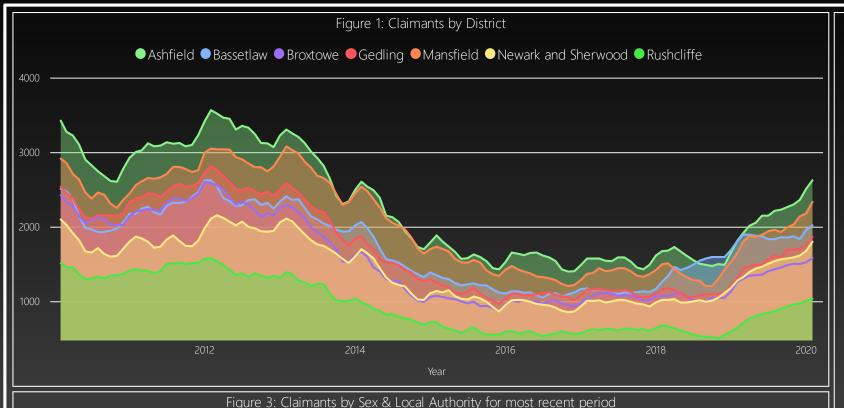
Notts County 2.60 %

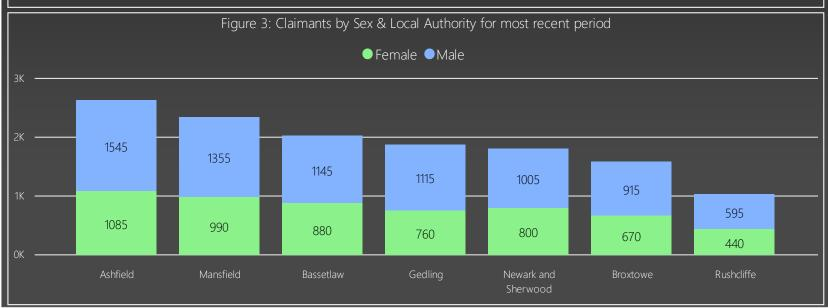
City **4.50** %





Claimants by Local Authority



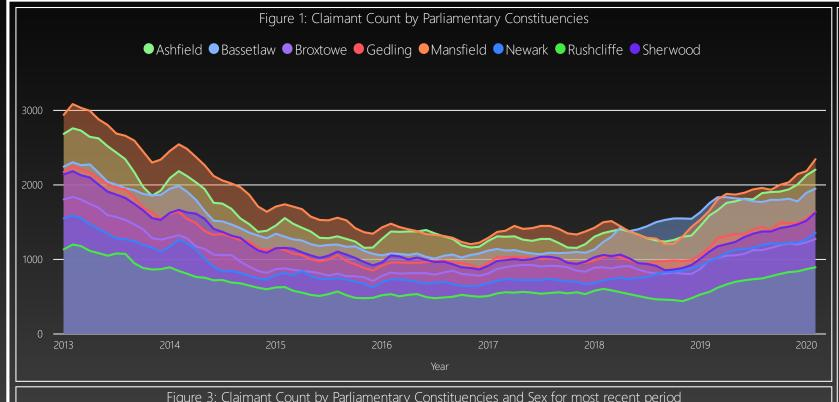


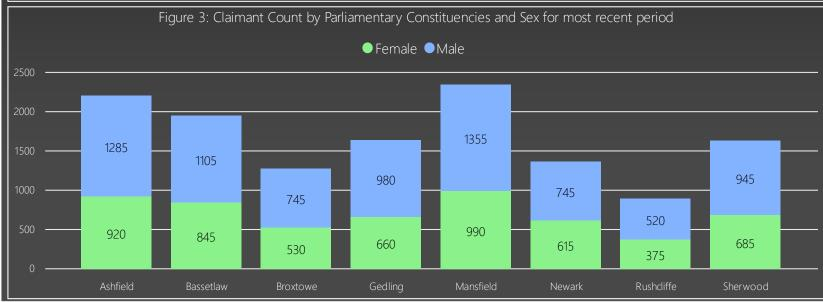


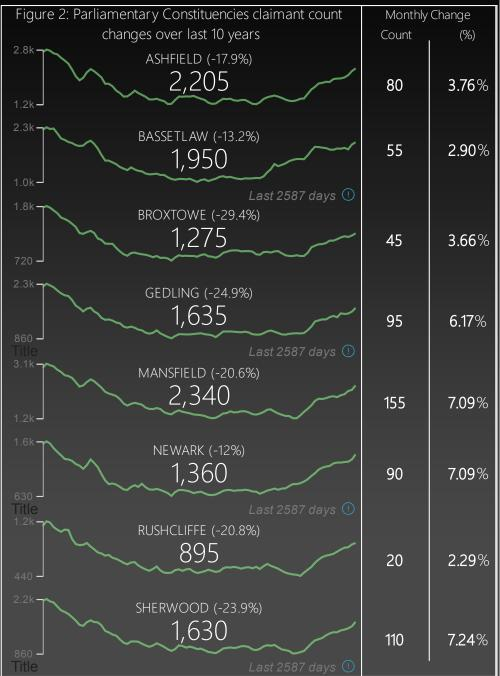


Nottinghamshire County Council

Claimants by Parliamentary Constituencies



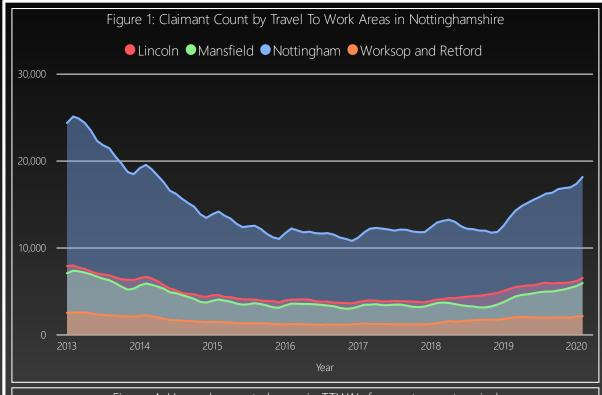


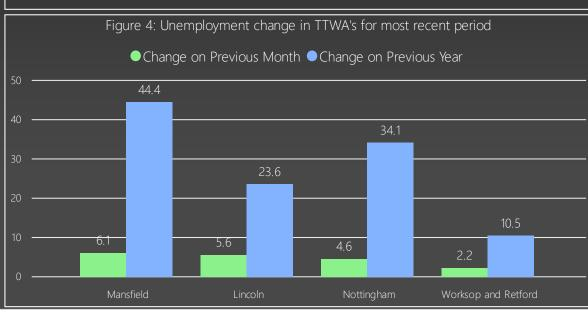


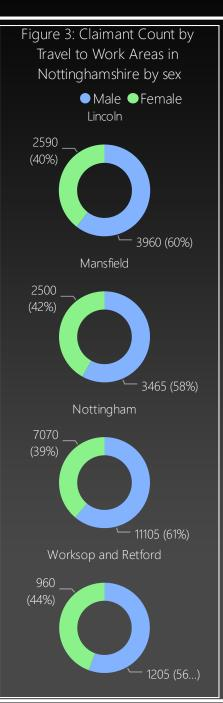


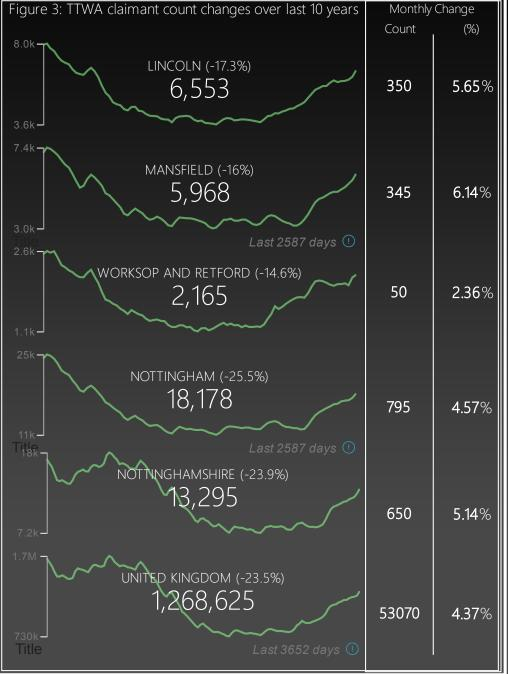
Nottinghamshire County Council

Claimants by Travel To Work Areas







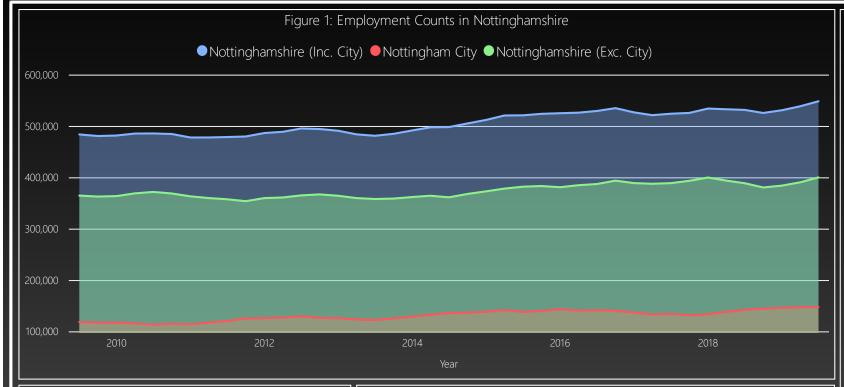


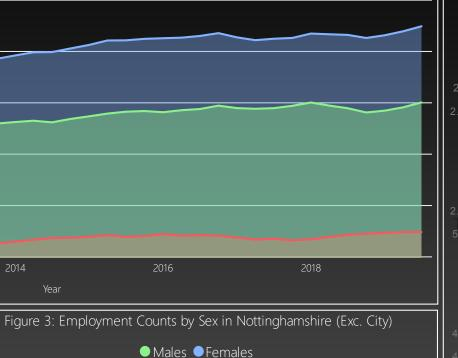


Employment Counts

% in employment of 16-64

75.60%





Ecnomically Active People: 418,800 Total in Employment: 400,800 Increase of 9,600 on previous period** In Employment - Employees: 344,700 In Employment - Self Employed: 55,300 Total Unemployed: 18,000 * Figures do not include Nottingham City ** Figures are for rolling 4 quarters

Employment Key Facts* for:

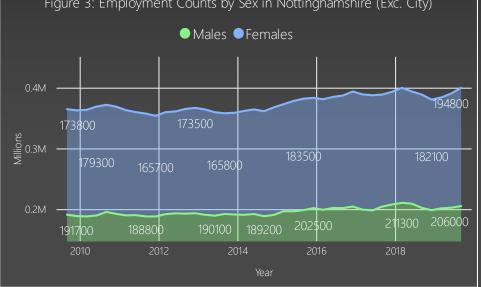




Figure 2: Employment count changes over last 10 years

UNITED KINGDOM (+11.8%)

33M ¬



Nottinghamshire County Council

Employment by Local Authority





Employment by Parliamentary Constituencies



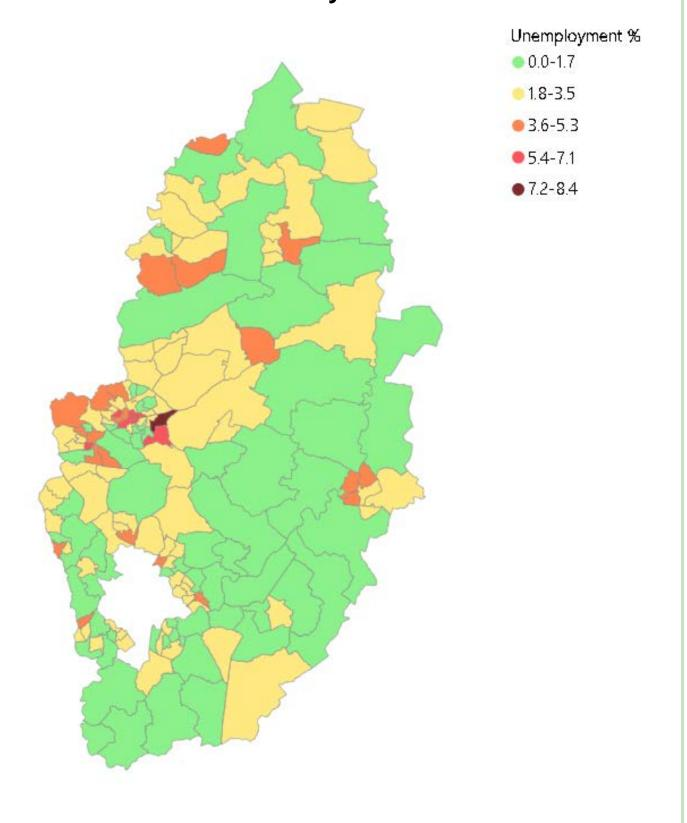


Nottinghamshire County Council

Employment by Travel to Work Areas



Unemployment Rates in Nottinghamshire Wards February 2019



** PERSONS ** NOTTINGHAMSHIRE WARD UNEMPLOYMENT ESTIMATES - FEBRUARY 2020 WARD RATES RANKED IN DESCENDING ORDER

District	Ward	Number	EST. %
Mansfield	Oak Tree	163	8.4
Mansfield	Newgate	136	6.1
Mansfield	Portland	126	6.1
Mansfield	Ransom Wood	121	6.1
Ashfield	Leamington	166	6
Mansfield	Broomhill	130	5.8
Mansfield	Carr Bank	130	5.4
Bassetlaw	Worksop South East	300	5.3
Broxtowe	Eastwood St Mary's	160	5.3
Ashfield	Abbey Hill	110	5.2
Mansfield	Ladybrook	135	5.2
Ashfield	Summit	240	5.1
Ashfield	Carsic	124	4.9
Ashfield	Central & New Cross	259	4.8
Broxtowe	Stapleford North	134	4.6
Gedling	Netherfield	174	4.6
Mansfield	Woodhouse	99	4.5
Mansfield	Bull Farm and Pleasley Hill	99	4.3
Newark and Sherwood	Castle	99	4.3
Mansfield	Woodlands	74	4.2
Bassetlaw	Harworth	209	4.1
Newark and Sherwood	Boughton	84	4.1
Newark and Sherwood	Devon	249	4.1
Newark and Sherwood	Bridge	203	3.9
Ashfield	Hucknall South	193	3.7
Ashfield	Stanton Hill & Teversal	83	3.7
Gedling	Daybrook	158	3.7
Bassetlaw	East Retford East	148	3.6
Bassetlaw	Worksop South	158	3.6
Ashfield	Hucknall Central	163	3.4
Bassetlaw	Worksop North West	188	3.4
Mansfield	Market Warsop	73	3.4
Bassetlaw	East Retford West	113	3.3
Mansfield	Racecourse	73	3.3
Ashfield	Hucknall West	188	3.2
Broxtowe	Eastwood Hilltop	108	3.2
Gedling	Bestwood St Albans	118	3.2
Mansfield	Netherfield	58	3.2
Ashfield	Huthwaite & Brierley	148	3.1
Bassetlaw	Langold	53	3.1
Gedling	Carlton Hill	193	3.1
Gedling	Ernehale	118	3.1
Gedling	Coppice	113	3
Mansfield	Brick Kiln	63	3
Mansfield	Kingsway	58	3
Mansfield	Penniment	53	3

Mansfield	Yeoman Hill	68	3
Newark and Sherwood	Ollerton	168	3
Ashfield	Selston	112	2.9
Bassetlaw	Carlton	92	2.9
Broxtowe	Kimberley	122	2.9
Broxtowe	Stapleford South West	107	2.9
Gedling	Carlton	107	2.9
Mansfield	Abbott	42	2.9
Ashfield	Jacksdale	62	2.8
Bassetlaw	East Retford South	87	2.8
Bassetlaw	Worksop East	107	2.8
Gedling	Phoenix	102	2.8
Ashfield	Kirkby Cross & Portland	77	2.7
Ashfield	Skegby	112	2.7
Ashfield	St Mary's	67	2.7
Broxtowe	Stapleford South East	87	2.7
Mansfield	Meden	42	2.7
Mansfield	Park Hall	57	2.7
Mansfield	Peafields	47	2.7
Mansfield	Warsop Carrs	67	2.7
Broxtowe	Chilwell West	127	2.6
Gedling	Cavendish	82	2.6
Newark and Sherwood	Rainworth South & Blidworth	97	2.6
Bassetlaw	East Retford North	92	2.5
Mansfield	Sandhurst	52	2.5
Mansfield	Sherwood	47	2.5
Ashfield	Hucknall North	162	2.4
Bassetlaw	Ranskill	32	2.4
Bassetlaw	Worksop North East	87	2.4
Gedling	Redhill	87	2.4
Newark and Sherwood	Balderton South	77	2.4
Newark and Sherwood	Beacon	147	2.4
Bassetlaw	Beckingham	32	2.3
Broxtowe	Beeston Central	107	2.3
Broxtowe	Beeston North	102	2.3
Rushcliffe	Edwalton	62	2.3
Ashfield	Kingsway	42	2.2
Bassetlaw	Clayworth	27	2.2
Bassetlaw	Misterton	32	2.2
Broxtowe	Beeston Rylands	77	2.2
Newark and Sherwood	Bilsthorpe	47	2.2
Ashfield	Ashfields	62	2.1
Broxtowe	Brinsley	27	2
Gedling	Colwick	42	2
Newark and Sherwood	Edwinstowe & Clipstone	132	2
Rushcliffe	Bingham East	62	2
Rushcliffe	Cotgrave	102	2
Rushcliffe	Lutterell	72	2
Rushcliffe	Nevile & Langar	32	2
Ashfield	Annesley & Kirkby Woodhouse	86	1.9
Mansfield	Ling Forest	31	1.9

Rushcliffe Trent Bridge 86 1.9 Bassetlaw Tuxford and Trent 46 1.8 Gedling Calverton 86 1.8 Gedling Porchester 91 1.8 Newark and Sherwood Balderton North & Coddington 71 1.8 Newark and Sherwood Rainworth North & Rufford 81 1.8 Rushcliffe Ruddington 86 1.8 Broxtowe Awsworth, Cossall & Trowell 51 1.7 Ashfield The Dales 31 1.6 Bassetlaw Welbeck 21 1.6 Bassetlaw Worksop North 96 1.6 Broxtowe Watnall & Nuthall West 46 1.6 Gedling Plains 76 1.6 Ashfield Sutton Junction & Harlow Wood 36 1.5 Broxtowe Greasley 56 1.5 Gedling Newstead Abbey 71 1.5 Mansfield Manu Valley 31 1.5		N. 1. 1	26	4.0
Bassetlaw Tuxford and Trent 46 1.8 Gedling Calverton 86 1.8 Gedling Porchester 91 1.8 Newark and Sherwood Balderton North & Coddington 71 1.8 Newark and Sherwood Rainworth North & Rufford 81 1.8 Rushcliffe Ruddington 86 1.8 Broxtowe Awsworth, Cossall & Trowell 51 1.7 Ashfield The Dales 31 1.6 Bassetlaw Worksop North 96 1.6 Gedling Gelling 66 1.5 Gedling Gelling 66 1.5 Gedling Newark and Sherwood Collingham 46	Mansfield	Newlands	36	1.9
Gedling Calverton 86 1.8 Gedling Porchester 91 1.8 Newark and Sherwood Balderton North & Coddington 71 1.8 Newark and Sherwood Rainworth North & Rufford 81 1.8 Ruschiffee Ruddington 86 1.8 Broxtowe Awsworth, Cossall & Trowell 51 1.7 Ashfield The Dales 31 1.6 Bassetlaw Welbeck 21 1.6 Bassetlaw Worksop North 96 1.6 Broxtowe Wataall & Nuthall West 46 1.8 Broxtowe Grasile 51 1.5 Gedling Plains 76 1.6 Broxtowe Grasiley 56 1.5 Gedling Gedling 66 1.5 Gedling Newstead Abbey 71 1.5 Mansfield Man Valley 31 1.5 Newstead Aberwood Collingham 46 1.5 Ru		3		
Gedling Porchester 91 1.8 Newark and Sherwood Balderton North & Coddington 71 1.8 Rushcliffe Ruddington 86 1.8 Broktowe Awsworth, Cossall & Trowell 51 1.7 Ashfield The Dales 31 1.6 Bassetlaw Welbeck 21 1.6 Bassetlaw Worksop North 96 1.6 Brottowe Watnall & Nuthall West 46 1.6 Gedling Plains 76 1.6 Ashfield Sutton Junction & Harlow Wood 36 1.5 Brottowe Greasley 56 1.5 Gedling Gedling 66 1.5 Gedling Newstead Abbey 71 1.5 Mansfield Maun Valley 31 1.5 Newark and Sherwood Collingham 46 1.5 Rushcliffe Bingham West 51 1.5 Rushcliffe Gamston North 26 1.5				
Newark and Sherwood Balderton North & Rufford 81 1.8 Newark and Sherwood Rainworth North & Rufford 81 1.8 Rushcliffe Ruddington 86 1.8 Broxtowe Awsworth, Cossall & Trowell 51 1.7 Ashfield The Dales 31 1.6 Bassetlaw Welbeck 21 1.6 Bassetlaw Worksop North 96 1.6 Broxtowe Watrall & Nuthall West 46 1.6 Gedling Plains 76 1.6 Broxtowe Grasley 56 1.5 Gedling Gedling Newstead Abbey 71 1.5 Mansfield Maun Valley 31 1.5 Newark and Sherwood Collingham 46 1.5 Rushcliffe Cropwell 21 1.5 Rushcliffe Keyworth & Wolds 66 1.5 Rushcliffe Keyworth & Wolds 66 1.5 Rushcliffe Lady Bay 56	_			
Newark and Sherwood Rainworth North & Rufford 81 1.8 Rushcliffe Ruddington 86 1.3 Broxtowe Awsworth, Cossall & Trowell 51 1.7 Ashfield The Dales 31 1.6 Bassetlaw Welbeck 21 1.6 Bassetlaw Worksop North 96 1.6 Broxtowe Watnall & Nuthall West 46 1.6 Gedling Plains 76 1.6 Ashfield Sutton Junction & Harlow Wood 36 1.5 Broxtowe Greasley 56 1.5 Gedling Gedling 66 1.5 Gedling Newark and Sherwood Collingham 46 1.5 Newark and Sherwood Collingham West 51 1.5 Rushcliffe Gropwell 21 1.5 Rushcliffe Gropwell 21 1.5 Rushcliffe Gamston North 26 1.4 Rushcliffe Keyworth & Wolds 66	_			
Rushcliffe Ruddington 86 1.8 Broxtowe Awsworth, Cossall & Trowell 51 1.7 Ashfield The Dales 31 1.6 Bassetlaw Welbeck 21 1.6 Bassetlaw Worksop North 96 1.6 Broxtowe Wathall & Nuthall West 46 1.6 Gedling Plains 76 1.6 Ashfield Sutton Junction & Harlow Wood 36 1.5 Broxtowe Greasley 56 1.5 Gedling Gedling 66 1.5 Gedling Newstead Abbey 71 1.5 Mansfield Maun Valley 31 1.5 Meshcliffe Bingham West 51 1.5 Rushcliffe Bingham West 51 1.5 Rushcliffe Gamston North 26 1.5 Rushcliffe Gometion North 26 1.5 Rushcliffe Lady Bay 56 1.5 Rushcliffe		_		
Broxtowe Awsworth, Cossall & Trowell 31 1.7 Ashfield The Dales 31 1.6 Bassetlaw Welbeck 21 1.6 Bassetlaw Worksop North 96 1.6 Broxtowe Watnall & Nuthall West 46 1.6 Gedling Plains 76 1.6 Ashfield Sutton Junction & Harlow Wood 36 1.5 Broxtowe Greasley 56 1.5 Gedling Gedling 66 1.5 Gedling Newstead Abbey 71 1.5 Mansfield Maun Valley 31 1.5 Newark and Sherwood Collingham 46 1.5 Rushcliffe Bingham West 51 1.5 Rushcliffe Gamston North 26 1.5 Rushcliffe Keyworth & Wolds 66 1.5 Rushcliffe Lady Bay 56 1.4 Broxtowe Beeston West 56 1.4 Broxtowe <td></td> <td></td> <td></td> <td></td>				
Ashfield The Dales 31 1.6 Bassetlaw Welbeck 21 1.6 Bassetlaw Worksop North 96 1.6 Broxtowe Watnall & Nuthall West 46 1.6 Gedling Plains 76 1.6 Ashfield Sutton Junction & Harlow Wood 36 1.5 Broxtowe Greasley 56 1.5 Gedling Gedling 66 1.5 Gedling Newstead Abbey 71 1.5 Mansfield Maun Valley 31 1.5 Mansfield Maun Valley 31 1.5 Mansfield Maun Valley 31 1.5 Mushcliffe Bingham West 51 1.5 Rushcliffe Bingham West 51 1.5 Rushcliffe Gementer Keyworth & Wolds 66 1.5 Rushcliffe Keyworth & Wolds 66 1.5 Rushcliffe Keyworth & Wolds 66 1.5 <		_		
Bassetlaw Welbeck 21 1.6 Bassetlaw Worksop North 96 1.6 Broxtowe Watnall & Nuthall West 46 1.6 Gedling Plains 76 1.5 Ashfield Sutton Junction & Harlow Wood 36 1.5 Broxtowe Greasley 56 1.5 Gedling Gedling Gedling 66 1.5 Gedling Newstead Abbey 71 1.5 Mansfield Maun Valley 31 1.5 Newark and Sherwood Collingham 46 1.5 Rushcliffe Bingham West 51 1.5 Rushcliffe Gropwell 21 1.5 Rushcliffe Keyworth & Wolds 66 1.5 Rushcliffe Keyworth & Wolds 66 1.5 Rushcliffe Lady Bay 56 1.5 Ashfield Underwood 26 1.4 Broxtowe Beeston West 56 1.5 R				
Bassetlaw Worksop North 96 1.6 Brotkowe Watnall & Nuthall West 46 1.6 Gedling Plains 76 1.6 Ashfield Sutton Junction & Harlow Wood 36 1.5 Broxtowe Greasley 56 1.5 Gedling Gedling 66 1.5 Gedling Newstead Abbey 71 1.5 Mansfield Maun Valley 31 1.5 Newark and Sherwood Collingham 46 1.5 Rushcliffe Bingham West 51 1.5 Rushcliffe Gamston North 26 1.5 Rushcliffe Gamston North 26 1.5 Rushcliffe Keyworth & Wolds 66 1.5 Rushcliffe Lady Bay 56 1.5 Ashfield Underwood 26 1.4 Broxtowe Beeston West 56 1.4 Gedling Woodthorpe 51 1.4 Rushcliffe				
Broxtowe Watnall & Nuthall West 46 1.6 Gedling Plains 76 1.6 Ashfield Sutton Junction & Harlow Wood 36 1.5 Broxtowe Greasley 56 1.5 Gedling Gedling 66 1.5 Gedling Newstead Abbey 71 1.5 Mansfield Maun Valley 31 1.5 Newark and Sherwood Collingham 46 1.5 Rushcliffe Bingham West 51 1.5 Rushcliffe Cropwell 21 1.5 Rushcliffe Keyworth & Wolds 66 1.5 Rushcliffe Keyworth & Wolds 66 1.5 Rushcliffe Lady Bay 56 1.5 Ashfield Underwood 26 1.4 Broxtowe Beeston West 56 1.4 Gedling Woodthorpe 51 1.4 Rushcliffe Radcliffe on Trent 66 1.3 Rushcliffe				
Gedling Plains 76 1.6 Ashfield Sutton Junction & Harlow Wood 36 1.5 Broxtowe Greasley 56 1.5 Gedling Gedling 66 1.5 Gedling Newstead Abbey 71 1.5 Mansfield Maun Valley 31 1.5 Newark and Sherwood Collingham 46 1.5 Rushcliffe Bingham West 51 1.5 Rushcliffe Gement West 51 1.5 Rushcliffe Gement North 26 1.5 Rushcliffe Keyworth & Wolds 66 1.5 Rushcliffe Lady Bay 56 1.5 Ashfield Underwood 26 1.4 Broxtowe Beeston West 56 1.4 Broxtowe Beeston West 56 1.4 Rushcliffe Gotham 21 1.4 Rushcliffe Radcliffe on Trent 66 1.4 Broxtowe Nutha		•		
Ashfield Sutton Junction & Harlow Wood 36 1.5 Broxtowe Greasley 56 1.5 Gedling Gedling 66 1.5 Gedling Newstead Abbey 71 1.5 Mansfield Maun Valley 31 1.5 Newark and Sherwood Collingham 46 1.5 Rushcliffe Bingham West 51 1.5 Rushcliffe Gemston North 26 1.5 Rushcliffe Gemston North 26 1.5 Rushcliffe Keyworth & Wolds 66 1.5 Rushcliffe Keyworth & Wolds 66 1.5 Rushcliffe Lady Bay 56 1.5 Ashfield Underwood 26 1.4 Broxtowe Beeston West 56 1.4 Gedling Woodthorpe 51 1.4 Mansfield Manor 21 1.4 Rushcliffe Gotham 21 1.4 Rushcliffe Goth				
Broxtowe Greasley 56 1.5 Gedling Gedling 66 1.5 Gedling Newstead Abbey 71 1.5 Mansfield Maun Valley 31 1.5 Newark and Sherwood Collingham 46 1.5 Rushcliffe Bingham West 51 1.5 Rushcliffe Gomston North 26 1.5 Rushcliffe Keyworth & Wolds 66 1.5 Rushcliffe Lady Bay 56 1.5 Ashfield Underwood 26 1.4 Broxtowe Beeston West 56 1.4 Gedling Woodthorpe 51 1.4 Mansfield Manor 21 1.4 Rushcliffe Gotham 21 1.4 Rushcliffe Radcliffe on Trent 66 1.3 Newark and Sherwood Ferndon & Fernwood 56 1.3 Newark and Sherwood Southwell 66 1.3 Rushcliffe <	_			
Gedling Gedling Newstead Abbey 71 1.5 Gedling Newstead Abbey 71 1.5 Mansfield Maun Valley 31 1.5 Newark and Sherwood Collingham 46 1.5 Rushcliffe Bingham West 51 1.5 Rushcliffe Cropwell 21 1.5 Rushcliffe Gamston North 26 1.5 Rushcliffe Keyworth & Wolds 66 1.5 Rushcliffe Keyworth & Wolds 66 1.5 Rushcliffe Lady Bay 56 1.5 Ashfield Underwood 26 1.5 Ashfield Underwood 26 1.4 Broxtowe Beeston West 56 1.4 Gedling Woodthorpe 51 1.4 Rushcliffe Gotham 21 1.4 Rushcliffe Radcliffe on Trent 66 1.4 Broxtowe Nuthall East & Strelley 66 1.3	Ashfield	Sutton Junction & Harlow Wood	36	
Gedling Newstead Abbey 71 1.5 Mansfield Maun Valley 31 1.5 Newark and Sherwood Collingham 46 1.5 Rushcliffe Bingham West 51 1.5 Rushcliffe Cropwell 21 1.5 Rushcliffe Keyworth & Wolds 66 1.5 Rushcliffe Lady Bay 56 1.5 Ashfield Underwood 26 1.4 Broxtowe Beeston West 56 1.5 Gedling Woodthorpe 51 1.4 Mansfield Manor 21 1.4 Rushcliffe Radcliffe on Trent 66 1.3 Rushcliffe Radcliffe on Trent 66 1.3 Newark and Sherwood Farndon & Fernwood 56 1.3 Newark and Sherwood Farndon & Fernwood 56 1.3 Rushcliffe Leake 61 1.3 Rushcliffe Musters 46 1.3 Rushcli		•	56	1.5
Mansfield Maun Valley 31 1.5 Newark and Sherwood Collingham 46 1.5 Rushcliffe Bingham West 51 1.5 Rushcliffe Cropwell 21 1.5 Rushcliffe Gamston North 26 1.5 Rushcliffe Keyworth & Wolds 66 1.5 Rushcliffe Lady Bay 56 1.5 Ashfield Underwood 26 1.4 Broxtowe Beeston West 56 1.4 Gedling Woodthorpe 51 1.4 Mansfield Manor 21 1.4 Rushcliffe Gotham 21 1.4 Rushcliffe Radcliffe on Trent 66 1.3 Newark and Sherwood Farndon & Fernwood 56 1.3 Newark and Sherwood Fernwood 56 1.3 Rushcliffe Musters 46 1.3 Rushcliffe Musters 46 1.3 Rushcliffe <	Gedling	Gedling	66	1.5
Newark and Sherwood Collingham 46 1.5 Rushcliffe Bingham West 51 1.5 Rushcliffe Cropwell 21 1.5 Rushcliffe Gamston North 26 1.5 Rushcliffe Keyworth & Wolds 66 1.5 Rushcliffe Lady Bay 56 1.5 Ashfield Underwood 26 1.4 Broxtowe Beeston West 56 1.4 Gedling Woodthorpe 51 1.4 Mansfield Manor 21 1.4 Rushcliffe Gotham 21 1.4 Rushcliffe Radcliffe on Trent 66 1.3 Newark and Sherwood Farndon & Fernwood 56 1.3 Newark and Sherwood Farndon & Fernwood 56 1.3 Rushcliffe Leake 61 1.3 Rushcliffe Musters 46 1.3 Ashfield Larwood 26 1.2 Bassetlaw	_	•	71	1.5
Rushcliffe Bingham West 51 1.5 Rushcliffe Cropwell 21 1.5 Rushcliffe Gamston North 26 1.5 Rushcliffe Keyworth & Wolds 66 1.5 Rushcliffe Lady Bay 56 1.5 Ashfield Underwood 26 1.4 Broxtowe Beeston West 56 1.4 Gedling Woodthorpe 51 1.4 Gedling Woodthorpe 51 1.4 Rushcliffe Gotham 21 1.4 Rushcliffe Gotham 21 1.4 Rushcliffe Radcliffe on Trent 66 1.3 Newark and Sherwood Farndon & Fernwood 56 1.3 Newark and Sherwood Farndon & Fernwood 56 1.3 Rushcliffe Musters 46 1.3 Rushcliffe Musters 46 1.3 Rushcliffe Leake 61 1.3 Rushcliffe Le	Mansfield	,	31	1.5
Rushcliffe Cropwell 21 1.5 Rushcliffe Gamston North 26 1.5 Rushcliffe Keyworth & Wolds 66 1.5 Rushcliffe Lady Bay 56 1.5 Ashfield Underwood 26 1.4 Broxtowe Beeston West 56 1.4 Gedling Woodthorpe 51 1.4 Mansfield Manor 21 1.4 Rushcliffe Gotham 21 1.4 Rushcliffe Radcliffe on Trent 66 1.4 Broxtowe Nuthall East & Strelley 46 1.3 Newark and Sherwood Fernwood 56 1.3 Rushcliffe Musters 46 1.3 Rushcliffe Musters <t< td=""><td>Newark and Sherwood</td><td>Collingham</td><td>46</td><td>1.5</td></t<>	Newark and Sherwood	Collingham	46	1.5
Rushcliffe Gamston North 26 1.5 Rushcliffe Keyworth & Wolds 66 1.5 Rushcliffe Lady Bay 56 1.5 Ashfield Underwood 26 1.4 Broxtowe Beeston West 56 1.4 Gedling Woodthorpe 51 1.4 Mansfield Manor 21 1.4 Rushcliffe Gotham 21 1.4 Rushcliffe Radcliffe on Trent 66 1.4 Broxtowe Nuthall East & Strelley 46 1.3 Newark and Sherwood Farndon & Fernwood 56 1.3 Newark and Sherwood Southwell 66 1.3 Rushcliffe Musters 46 1.3 Rushcliffe Mus	Rushcliffe	Bingham West	51	1.5
Rushcliffe Keyworth & Wolds 66 1.5 Rushcliffe Lady Bay 56 1.5 Ashfield Underwood 26 1.4 Broxtowe Beeston West 56 1.4 Gedling Woodthorpe 51 1.4 Mansfield Manor 21 1.4 Rushcliffe Gotham 21 1.4 Rushcliffe Radcliffe on Trent 66 1.4 Broxtowe Nuthall East & Strelley 46 1.3 Newark and Sherwood Farndon & Fernwood 56 1.3 Newark and Sherwood Southwell 66 1.3 Rushcliffe Leake 61 1.3 Rushcliffe Musters 46 1.3 Rushcliffe Musters 46 1.3 Ashfield Larwood 26 1.2 Bassetlaw Everton 21 1.2 Gedling Trent Valley 36 1.2 Mansfield Lindhurst <td>Rushcliffe</td> <td>Cropwell</td> <td>21</td> <td>1.5</td>	Rushcliffe	Cropwell	21	1.5
Rushcliffe Lady Bay 56 1.5 Ashfield Underwood 26 1.4 Broxtowe Beeston West 56 1.4 Gedling Woodthorpe 51 1.4 Mansfield Manor 21 1.4 Rushcliffe Gotham 21 1.4 Rushcliffe Radcliffe on Trent 66 1.4 Broxtowe Nuthall East & Strelley 46 1.3 Newark and Sherwood Farndon & Fernwood 56 1.3 Newark and Sherwood Southwell 66 1.3 Rushcliffe Leake 61 1.3 Rushcliffe Musters 46 1.3 Ashfield Larwood 26 1.2 Bassetlaw Everton 21 1.2 Broxtowe Attenborough & Chilwell East 51 1.2 Gedling Trent Valley 36 1.2 Mansfield Lindhurst 21 1.2 Newark and Sherwood	Rushcliffe	Gamston North	26	1.5
Ashfield Underwood 26 1.4 Broxtowe Beeston West 56 1.4 Gedling Woodthorpe 51 1.4 Mansfield Manor 21 1.4 Rushcliffe Gotham 21 1.4 Rushcliffe Radcliffe on Trent 66 1.4 Broxtowe Nuthall East & Strelley 46 1.3 Newark and Sherwood Farndon & Fernwood 56 1.3 Newark and Sherwood Southwell 66 1.3 Rushcliffe Leake 61 1.3 Rushcliffe Musters 46 1.3 Rushcliffe Musters 46 1.3 Ashfield Larwood 26 1.2 Broxtowe Attenborough & Chilwell East 51 1.2 Gedling Trent Valley 36 1.2 Mansfield Lindhurst 21 1.2 Mewark and Sherwood Farnsfield 21 1.2 Newark and Sherwood Farnsfield 21 1.2 Resottowe Eas	Rushcliffe	Keyworth & Wolds	66	1.5
Broxtowe Beeston West 56 1.4 Gedling Woodthorpe 51 1.4 Mansfield Manor 21 1.4 Rushcliffe Gotham 21 1.4 Rushcliffe Radcliffe on Trent 66 1.4 Broxtowe Nuthall East & Strelley 46 1.3 Newark and Sherwood Farndon & Fernwood 56 1.3 Newark and Sherwood Farndon & Fernwood 66 1.3 Rushcliffe Leake 61 1.3 Rushcliffe Musters 46 1.3 Ashfield Larwood 26 1.2 Bassetlaw Everton 21 1.2 Broxtowe Attenborough & Chilwell East 51 1.2 Gedling Trent Valley 36 1.2 Mansfield Lindhurst 21 1.2 Mansfield Oakham 21 1.2 Newark and Sherwood Farnsfield 21 1.2 Broxtowe <td>Rushcliffe</td> <td>Lady Bay</td> <td>56</td> <td>1.5</td>	Rushcliffe	Lady Bay	56	1.5
Gedling Woodthorpe 51 1.4 Mansfield Manor 21 1.4 Rushcliffe Gotham 21 1.4 Rushcliffe Radcliffe on Trent 66 1.4 Broxtowe Nuthall East & Strelley 46 1.3 Newark and Sherwood Farndon & Fernwood 56 1.3 Newark and Sherwood Southwell 66 1.3 Rushcliffe Leake 61 1.3 Rushcliffe Musters 46 1.3 Ashfield Larwood 26 1.2 Bassetlaw Everton 21 1.2 Broxtowe Attenborough & Chilwell East 51 1.2 Gedling Trent Valley 36 1.2 Mansfield Lindhurst 21 1.2 Mansfield Oakham 21 1.2 Newark and Sherwood Farnsfield 21 1.2 Newark and Sherwood Farnsfield 21 1.2 Broxtowe Eastwood Hall 16 1.1 Mansfield Berry	Ashfield	Underwood	26	1.4
Mansfield Manor 21 1.4 Rushcliffe Gotham 21 1.4 Rushcliffe Radcliffe on Trent 66 1.4 Broxtowe Nuthall East & Strelley 46 1.3 Newark and Sherwood Farndon & Fernwood 56 1.3 Newark and Sherwood Southwell 66 1.3 Rushcliffe Leake 61 1.3 Rushcliffe Musters 46 1.3 Ashfield Larwood 26 1.2 Bassetlaw Everton 21 1.2 Broxtowe Attenborough & Chilwell East 51 1.2 Gedling Trent Valley 36 1.2 Mansfield Lindhurst 21 1.2 Mansfield Oakham 21 1.2 Newark and Sherwood Farnsfield 21 1.2 Newark and Sherwood Farnsfield 21 1.2 Broxtowe Eastwood Hall 16 1.1 Gedling Dumbles 16 1.1 Mansfield Berry Hi	Broxtowe	Beeston West	56	1.4
Rushcliffe Gotham 21 1.4 Rushcliffe Radcliffe on Trent 66 1.4 Broxtowe Nuthall East & Strelley 46 1.3 Newark and Sherwood Farndon & Fernwood 56 1.3 Newark and Sherwood Southwell 66 1.3 Rushcliffe Leake 61 1.3 Rushcliffe Musters 46 1.3 Ashfield Larwood 26 1.2 Bassetlaw Everton 21 1.2 Broxtowe Attenborough & Chilwell East 51 1.2 Gedling Trent Valley 36 1.2 Mansfield Lindhurst 21 1.2 Mansfield Oakham 21 1.2 Mewark and Sherwood Farnsfield 21 1.2 Broxtowe Eastwood Hall 16 1.1 Gedling Dumbles 16 1.1 Mansfield Berry Hill 16 1.1 Mansfield Kings Walk 26 1.1 Bassetlaw Rampton	Gedling	Woodthorpe	51	1.4
Rushcliffe Radcliffe on Trent 66 1.4 Broxtowe Nuthall East & Strelley 46 1.3 Newark and Sherwood Farndon & Fernwood 56 1.3 Newark and Sherwood Southwell 66 1.3 Rushcliffe Leake 61 1.3 Rushcliffe Musters 46 1.3 Ashfield Larwood 26 1.2 Bassetlaw Everton 21 1.2 Broxtowe Attenborough & Chilwell East 51 1.2 Gedling Trent Valley 36 1.2 Mansfield Lindhurst 21 1.2 Mansfield Oakham 21 1.2 Newark and Sherwood Farnsfield 21 1.2 Broxtowe Eastwood Hall 16 1.1 Gedling Dumbles 16 1.1 Mansfield Kings Walk 26 1.1 Bassetlaw Rampton 16 1 Mansfield Eakring 16 1 Mansfield Grange Farm	Mansfield	Manor	21	1.4
Broxtowe Nuthall East & Strelley 46 1.3 Newark and Sherwood Farndon & Fernwood 56 1.3 Newark and Sherwood Southwell 66 1.3 Rushcliffe Leake 61 1.3 Rushcliffe Musters 46 1.3 Ashfield Larwood 26 1.2 Bassetlaw Everton 21 1.2 Broxtowe Attenborough & Chilwell East 51 1.2 Gedling Trent Valley 36 1.2 Mansfield Lindhurst 21 1.2 Mansfield Oakham 21 1.2 Newark and Sherwood Farnsfield 21 1.2 Broxtowe Eastwood Hall 16 1.1 Gedling Dumbles 16 1.1 Mansfield Berry Hill 16 1.1 Mansfield Kings Walk 26 1.1 Bassetlaw Rampton 16 1 Mansfield Grange Farm 21 1	Rushcliffe	Gotham	21	1.4
Newark and Sherwood Farndon & Fernwood 56 1.3 Newark and Sherwood Southwell 66 1.3 Rushcliffe Leake 61 1.3 Rushcliffe Musters 46 1.3 Ashfield Larwood 26 1.2 Bassetlaw Everton 21 1.2 Broxtowe Attenborough & Chilwell East 51 1.2 Gedling Trent Valley 36 1.2 Mansfield Lindhurst 21 1.2 Mansfield Oakham 21 1.2 Newark and Sherwood Farnsfield 21 1.2 Broxtowe Eastwood Hall 16 1.1 Gedling Dumbles 16 1.1 Mansfield Berry Hill 16 1.1 Mansfield Kings Walk 26 1.1 Bassetlaw Rampton 16 1 Mansfield Eakring 16 1 Mansfield Grange Farm 21 1	Rushcliffe	Radcliffe on Trent	66	1.4
Newark and Sherwood Southwell 66 1.3 Rushcliffe Leake 61 1.3 Rushcliffe Musters 46 1.3 Ashfield Larwood 26 1.2 Bassetlaw Everton 21 1.2 Broxtowe Attenborough & Chilwell East 51 1.2 Gedling Trent Valley 36 1.2 Mansfield Lindhurst 21 1.2 Mansfield Oakham 21 1.2 Newark and Sherwood Farnsfield 21 1.2 Broxtowe Eastwood Hall 16 1.1 Gedling Dumbles 16 1.1 Mansfield Berry Hill 16 1.1 Mansfield Kings Walk 26 1.1 Bassetlaw Rampton 16 1 Mansfield Eakring 16 1 Mansfield Grange Farm 21 1	Broxtowe	Nuthall East & Strelley	46	1.3
Rushcliffe Leake 61 1.3 Rushcliffe Musters 46 1.3 Ashfield Larwood 26 1.2 Bassetlaw Everton 21 1.2 Broxtowe Attenborough & Chilwell East 51 1.2 Gedling Trent Valley 36 1.2 Mansfield Lindhurst 21 1.2 Mansfield Oakham 21 1.2 Newark and Sherwood Farnsfield 21 1.2 Broxtowe Eastwood Hall 16 1.1 Gedling Dumbles 16 1.1 Mansfield Berry Hill 16 1.1 Mansfield Kings Walk 26 1.1 Bassetlaw Rampton 16 1 Mansfield Eakring 16 1 Mansfield Grange Farm 21 1	Newark and Sherwood	Farndon & Fernwood	56	1.3
Rushcliffe Leake 61 1.3 Rushcliffe Musters 46 1.3 Ashfield Larwood 26 1.2 Bassetlaw Everton 21 1.2 Broxtowe Attenborough & Chilwell East 51 1.2 Gedling Trent Valley 36 1.2 Mansfield Lindhurst 21 1.2 Mansfield Oakham 21 1.2 Newark and Sherwood Farnsfield 21 1.2 Broxtowe Eastwood Hall 16 1.1 Gedling Dumbles 16 1.1 Mansfield Berry Hill 16 1.1 Mansfield Kings Walk 26 1.1 Bassetlaw Rampton 16 1 Mansfield Eakring 16 1 Mansfield Grange Farm 21 1	Newark and Sherwood	Southwell	66	1.3
RushcliffeMusters461.3AshfieldLarwood261.2BassetlawEverton211.2BroxtoweAttenborough & Chilwell East511.2GedlingTrent Valley361.2MansfieldLindhurst211.2MansfieldOakham211.2Newark and SherwoodFarnsfield211.2BroxtoweEastwood Hall161.1GedlingDumbles161.1MansfieldBerry Hill161.1MansfieldKings Walk261.1BassetlawRampton161MansfieldEakring161MansfieldGrange Farm211	Rushcliffe	Leake	61	
Ashfield Larwood 26 1.2 Bassetlaw Everton 21 1.2 Broxtowe Attenborough & Chilwell East 51 1.2 Gedling Trent Valley 36 1.2 Mansfield Lindhurst 21 1.2 Mansfield Oakham 21 1.2 Newark and Sherwood Farnsfield 21 1.2 Broxtowe Eastwood Hall 16 1.1 Gedling Dumbles 16 1.1 Mansfield Berry Hill 16 1.1 Mansfield Kings Walk 26 1.1 Bassetlaw Rampton 16 1 Mansfield Eakring 16 1 Mansfield Grange Farm 21 1	Rushcliffe			
BassetlawEverton211.2BroxtoweAttenborough & Chilwell East511.2GedlingTrent Valley361.2MansfieldLindhurst211.2MansfieldOakham211.2Newark and SherwoodFarnsfield211.2BroxtoweEastwood Hall161.1GedlingDumbles161.1MansfieldBerry Hill161.1MansfieldKings Walk261.1BassetlawRampton161MansfieldEakring161MansfieldGrange Farm211	Ashfield			
BroxtoweAttenborough & Chilwell East511.2GedlingTrent Valley361.2MansfieldLindhurst211.2MansfieldOakham211.2Newark and SherwoodFarnsfield211.2BroxtoweEastwood Hall161.1GedlingDumbles161.1MansfieldBerry Hill161.1MansfieldKings Walk261.1BassetlawRampton161MansfieldEakring161MansfieldGrange Farm211				
GedlingTrent Valley361.2MansfieldLindhurst211.2MansfieldOakham211.2Newark and SherwoodFarnsfield211.2BroxtoweEastwood Hall161.1GedlingDumbles161.1MansfieldBerry Hill161.1MansfieldKings Walk261.1BassetlawRampton161MansfieldEakring161MansfieldGrange Farm211				
MansfieldLindhurst211.2MansfieldOakham211.2Newark and SherwoodFarnsfield211.2BroxtoweEastwood Hall161.1GedlingDumbles161.1MansfieldBerry Hill161.1MansfieldKings Walk261.1BassetlawRampton161MansfieldEakring161MansfieldGrange Farm211		_		
MansfieldOakham211.2Newark and SherwoodFarnsfield211.2BroxtoweEastwood Hall161.1GedlingDumbles161.1MansfieldBerry Hill161.1MansfieldKings Walk261.1BassetlawRampton161MansfieldEakring161MansfieldGrange Farm211	_	•		
Newark and Sherwood Farnsfield 21 1.2 Broxtowe Eastwood Hall 16 1.1 Gedling Dumbles 16 1.1 Mansfield Berry Hill 16 1.1 Mansfield Kings Walk 26 1.1 Bassetlaw Rampton 16 1 Mansfield Eakring 16 1 Mansfield Grange Farm 21 1				
Broxtowe Eastwood Hall 16 1.1 Gedling Dumbles 16 1.1 Mansfield Berry Hill 16 1.1 Mansfield Kings Walk 26 1.1 Bassetlaw Rampton 16 1 Mansfield Eakring 16 1 Mansfield Grange Farm 21 1				
GedlingDumbles161.1MansfieldBerry Hill161.1MansfieldKings Walk261.1BassetlawRampton161MansfieldEakring161MansfieldGrange Farm211				
MansfieldBerry Hill161.1MansfieldKings Walk261.1BassetlawRampton161MansfieldEakring161MansfieldGrange Farm211				
MansfieldKings Walk261.1BassetlawRampton161MansfieldEakring161MansfieldGrange Farm211	_			
Bassetlaw Rampton 16 1 Mansfield Eakring 16 1 Mansfield Grange Farm 21 1		•		
Mansfield Eakring 16 1 Mansfield Grange Farm 21 1		_		
Mansfield Grange Farm 21 1		•		
		_		
Mansheld Holly 21 1		_		
		,	21	_

Rushcliffe	Sutton Bonington	11	1
Bassetlaw	Sturton	10	0.9
Bassetlaw	Sutton	20	0.9
Broxtowe	Toton & Chilwell Meadows	50	0.9
Rushcliffe	Abbey	30	0.9
Rushcliffe	East Bridgford	15	0.9
Bassetlaw	Blyth	10	0.8
Broxtowe	Bramcote	35	0.8
Mansfield	Hornby	15	0.8
Newark and Sherwood	Lowdham	20	0.8
Newark and Sherwood	Muskham	15	0.8
Rushcliffe	Compton Acres	25	0.8
Newark and Sherwood	Dover Beck	10	0.7
Newark and Sherwood	Sutton-on-Trent	15	0.7
Newark and Sherwood	Trent	10	0.7
Rushcliffe	Bunny	10	0.6
Rushcliffe	Cranmer	15	0.6
Rushcliffe	Thoroton	10	0.6
Bassetlaw	East Markham	10	0.5
Rushcliffe	Gamston South	10	0.4
Rushcliffe	Tollerton	5	0.2