

## **Employment Bulletin**

Issue No. 07 (New Format)

December 2019

#### Claimant Key Facts (monthly)

- Increase of 305 on previous month.
- > Jobless total now at 21,975.
- Claimant count rates in December 2019 (residence based):
  - United Kingdom 2.90%
  - East Midlands 2.60%
  - Nottinghamshire 3.30%
  - Notts County 2.40%
  - o City **4.20%**.

#### **Employment Key Facts\*** (Oct 2018-Sep 2019)

- ➤ Economically active people 418,800.
- ➤ Total in employment 400,800.
- ➤ Increase of **9,600** on previous period\*\*.
- ➤ In employment employees: 344,700.
- In employment self-employed: **55,300**.
- Total unemployed 18,000.
  - \* Figures do not include Nottingham City. \*\* Figures are for rolling 4 quarters.

### **Claimant Counts**

As of December 2019, the Claimant Count for the Nottinghamshire region is 305 higher than it was a month ago. For the City, this equates to 9,725 claimants, whilst the County has 12,220, which is made up of 7,035 males and 5,185 females.

The claimant counts also increased in six Local Authority **Districts** in the region, over the month. The largest increase was in Mansfield, which saw a rise of 110 individuals, equalling a change of 5.41%. Meanwhile, there was a decrease of 25 individuals in Bassetlaw, or -1.33%.

Across the **Districts** gender wise, Ashfield has the greatest number of claimants with 2,370. This is broken down by 975 females and 1,395 males. The lowest is Rushcliffe with 990 claimants, made up of 420 females and 570 males.

As for the **Parliamentary Constituencies**, claimants increased in seven of the eight during December. The largest increase was in Mansfield, with a rise of 110 over the month, representing a 5.41% growth. There was a decrease in Bassetlaw, with a decline of 15 individuals, representing a 0.83% reduction.

Compared to a year ago, the rates of change across Parliamentary Constituencies range from 14.56% in Bassetlaw, to 77.08% in Rushcliffe. The average rate of change across all eight areas is 42.33%.

Additionally, against the previous month, three of the four of the TTWA's have increased their claimant numbers. Mansfield saw the largest growth, increasing by 190 individuals, or 3.63%. There was a decrease in Worksop and Retford involving 10 claimants, equalling a decline of 0.50%.

#### **Employment Counts**

For quarter three of 2019, the **Employment Count** in Nottinghamshire totals 418,800. This is split between 148,300 individuals within the City and 400,800 across the remaining County, totalling 206,000 males and 194,800 females respectively.

Within the **Districts**. Rushcliffe has the highest percentage of those in employment aged between 16 to 64, with 81.90%. This is broken down by 83.70% of its 16-64 male population being in employment, and 80.00% of females. The lowest in the region is Newark and Sherwood, with a total rating of 72.70%.

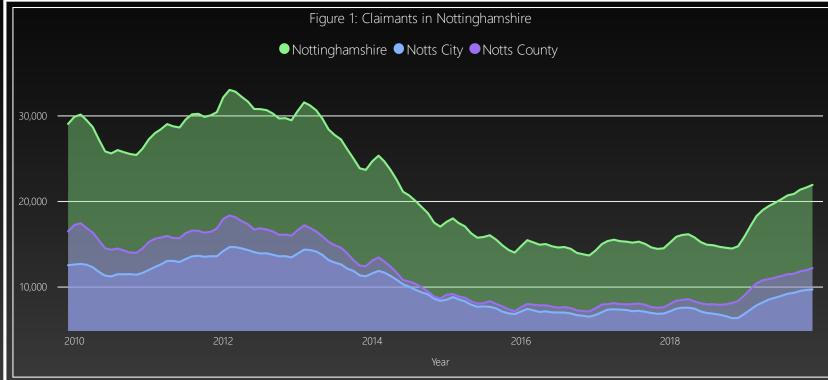
Of these **Districts**, Rushcliffe also has the highest percentage of those aged 16-64 in self-employment, with 15.00%. The lowest in Nottinghamshire is Mansfield with 4.90%.

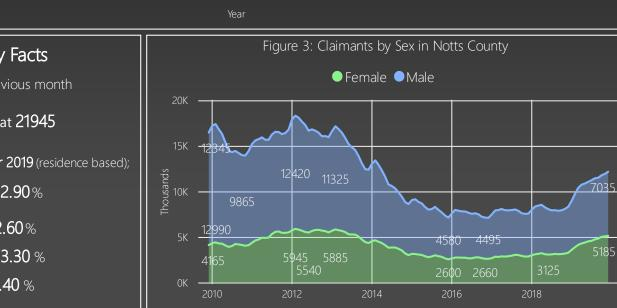
Of the **Parliamentary Constituencies**, all eight have increased compared to quarter two. The highest of these is Newark, with an employment count of 56,400, and the lowest is Gedling with 45,300.

Gender wise, the Parliamentary Constituency of Ashfield has the greatest percentage of males aged 16-64 in employment, on 82.30%. Broxtowe has the most females in employment for the same aged band, with a rating of 80.50%.

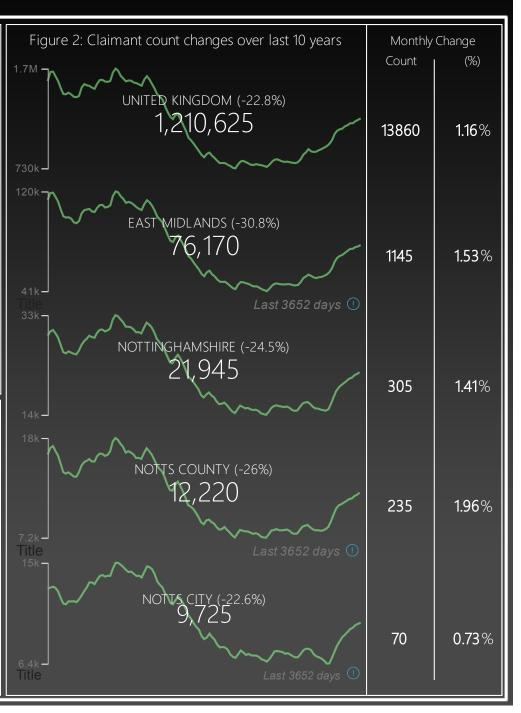
Comparatively, against the previous quarter, three of the four TTWA's have increased the number of individuals in employment in their respective regions. This includes Lincoln on 77.90%, an increase of 0.10%, Nottingham on 73.80%, up 0.80%, and Worksop and Retford on 78.20%, up 3.4%. Mansfield has seen a marginal decrease of 0.60%, with an employment rating now of 72.5%.

## Claimant Counts





5185



### Claimant Key Facts

Increase of 305 on previous month

Jobless total now at 21945

Claimant count rates in **December 2019** (residence based);

United Kingdom 2.90%

East Midlands 2.60%

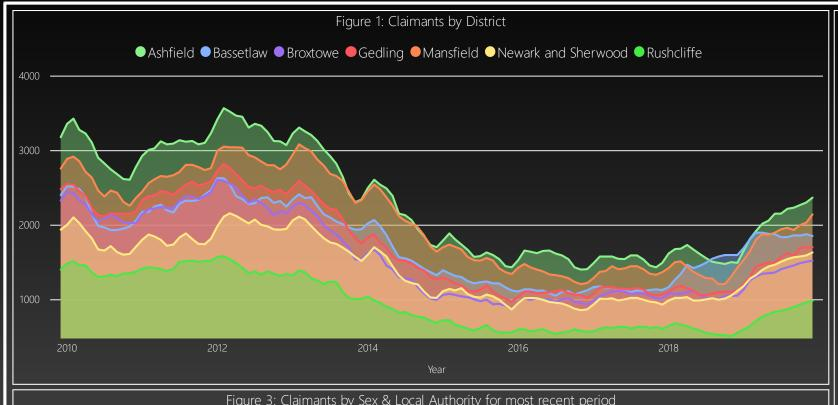
Nottinghamshire 3.30 %

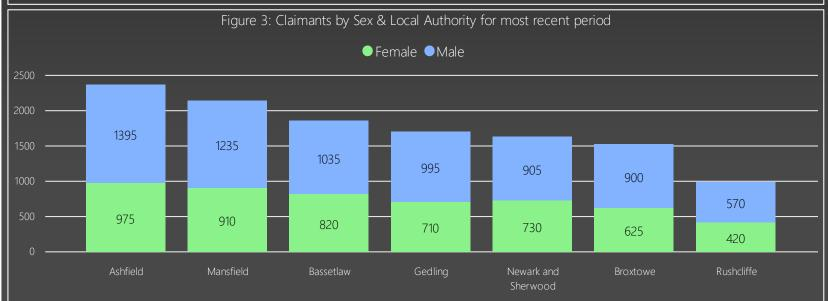
Notts County 2.40 %

City **4.20** %



## Claimants by Local Authority



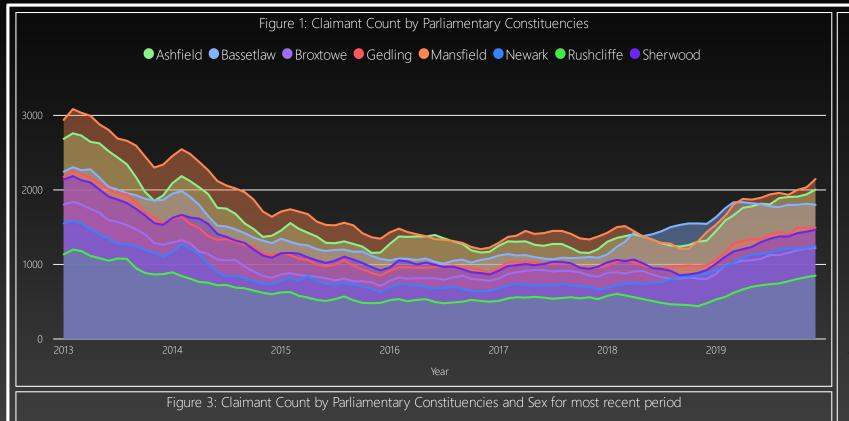


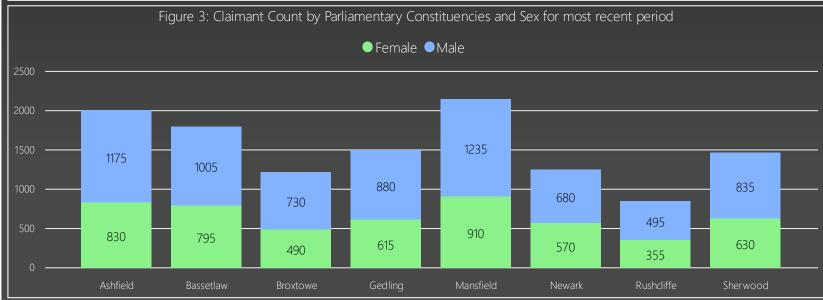




### Nottinghamshire County Council

## Claimants by Parliamentary Constituencies



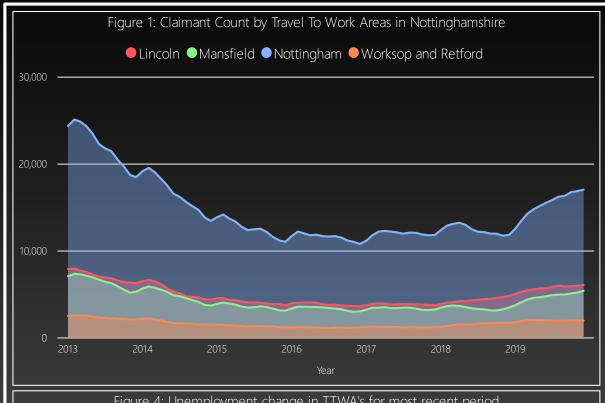


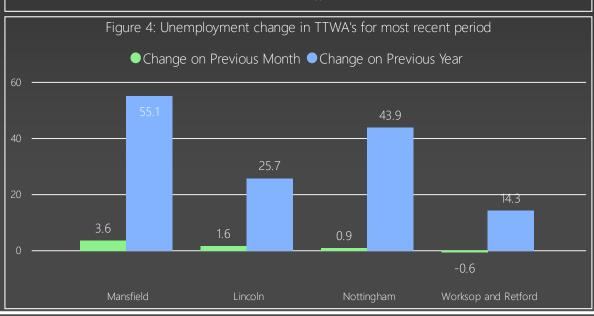


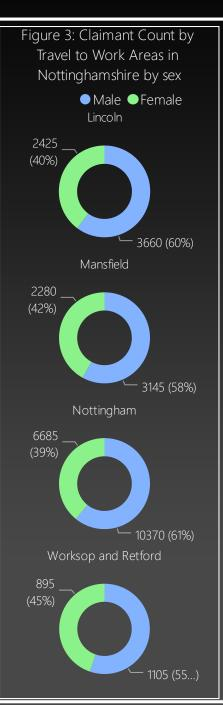


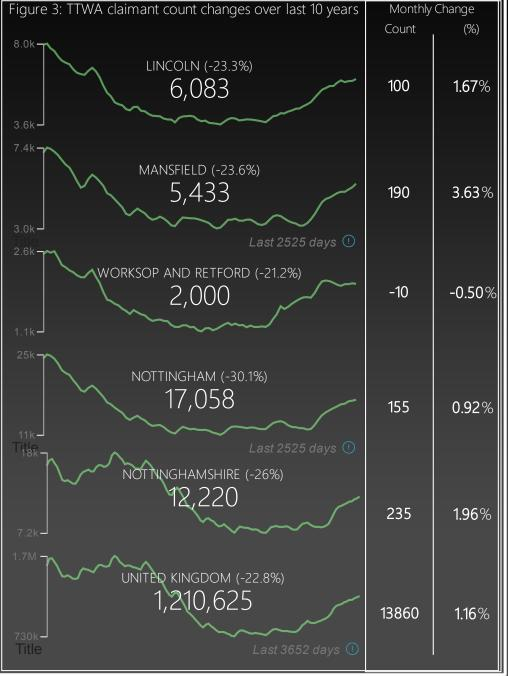
# Nottinghamshire County Council

## Claimants by Travel To Work Areas



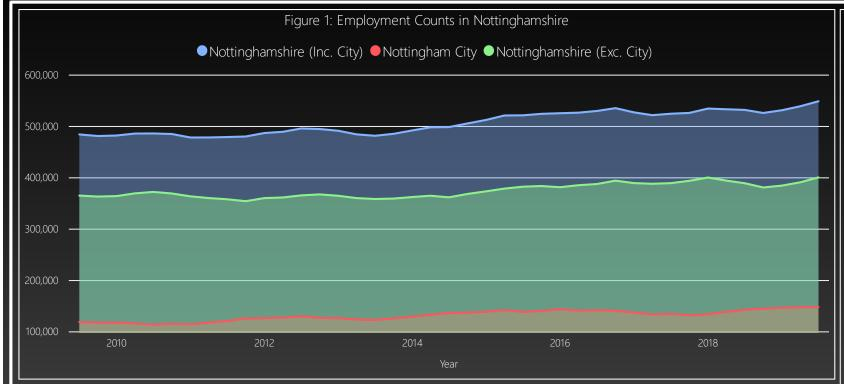




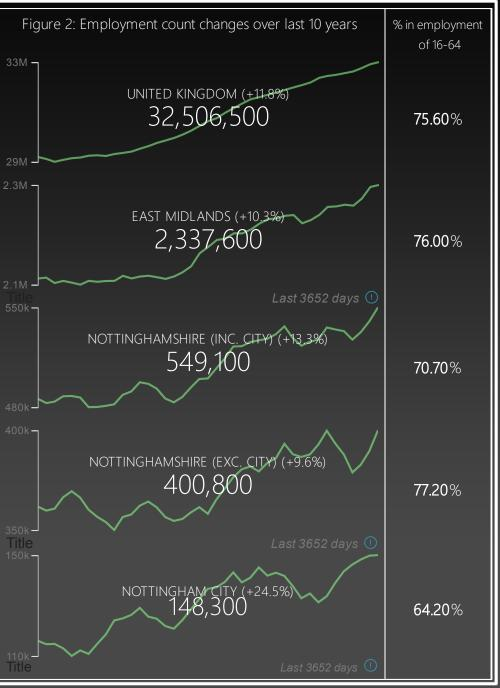




## **Employment Counts**







194800

182100

211300 206000



# Nottinghamshire County Council

# Employment by Local Authority





## Employment by Parliamentary Constituencies



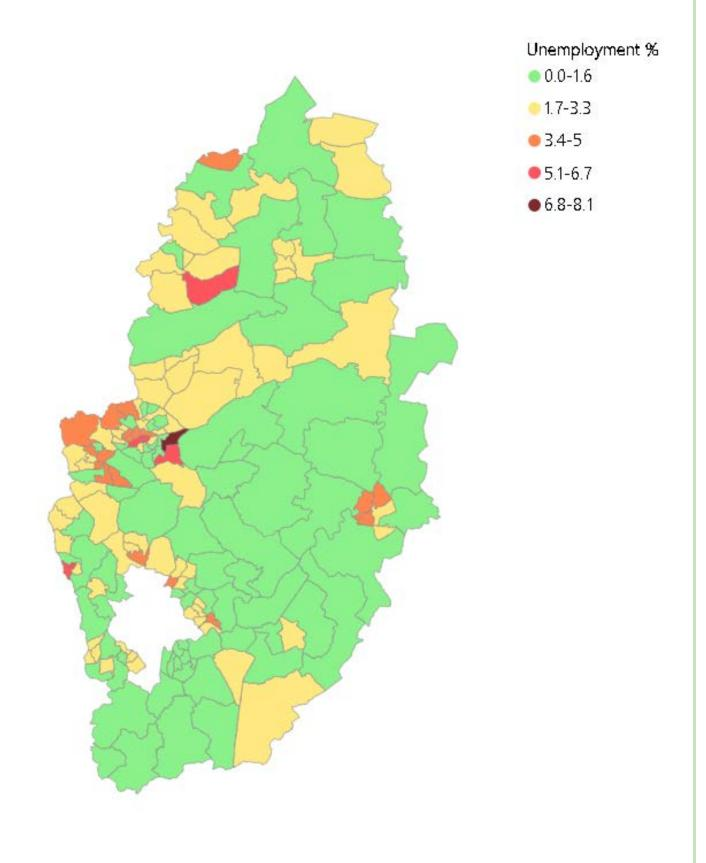


### Nottinghamshire County Council

## Employment by Travel to Work Areas



# Unemployment Rates in Nottinghamshire Wards December 2019



## \*\* PERSONS \*\* NOTTINGHAMSHIRE WARD UNEMPLOYMENT ESTIMATES - DECEMBER 2019 WARD RATES RANKED IN DESCENDING ORDER

District	Ward	Number	EST. %
Mansfield	Oak Tree	158	8.1
Mansfield	Newgate	136	6.2
Mansfield	Ransom Wood	121	6.1
Mansfield	Broomhill	125	5.7
Ashfield	Leamington	155	5.6
Mansfield	Portland	120	5.6
Broxtowe	Eastwood St Mary's	165	5.5
Mansfield	Carr Bank	130	5.5
Mansfield	Ladybrook	130	5.1
Ashfield	Abbey Hill	104	4.9
Bassetlaw	Worksop South East	274	4.9
Ashfield	Carsic	124	4.8
Ashfield	Summit	219	4.7
Ashfield	Central & New Cross	244	4.5
Broxtowe	Stapleford North	129	4.4
Mansfield	Woodhouse	94	4.4
Gedling	Netherfield	159	4.2
Newark and Sherwood	Castle	99	4.2
Newark and Sherwood	Bridge	214	4.1
Newark and Sherwood	Boughton	84	4
Mansfield	Woodlands	73	3.9
Newark and Sherwood	Devon	233	3.9
Bassetlaw	Harworth	193	3.8
Mansfield	Bull Farm and Pleasley Hill	88	3.8
Mansfield	Market Warsop	83	3.8
Ashfield	Stanton Hill & Teversal	78	3.6
Ashfield	Hucknall South	178	3.5
Bassetlaw	East Retford East	143	3.5
Ashfield	Hucknall Central	158	3.4
Bassetlaw	Worksop South	148	3.4
Gedling	Daybrook	148	3.4
Bassetlaw	Worksop North West	178	3.2
Gedling	Coppice	118	3.2
Mansfield	Kingsway	63	3.2
Bassetlaw	Langold	53	3.1
Broxtowe	Eastwood Hilltop	103	3.1
Gedling	Ernehale	123	3.1
Mansfield	Netherfield	53	3.1
Mansfield	Penniment	58	3.1
Bassetlaw	East Retford West	103	3
Gedling	Bestwood St Albans	113	3
Gedling	Carlton	113	3
Mansfield	Peafields	53	3
Ashfield	Hucknall West	172	2.9
Bassetlaw	East Retford South	92	2.9
Broxtowe	Stapleford South West	107	2.9

Gedling	Carlton Hill	177	2.9
Mansfield	Abbott	42	2.9
Mansfield	Warsop Carrs	67	2.9
Ashfield	St Mary's	67	2.8
Bassetlaw	Carlton	87	2.8
Broxtowe	Kimberley	117	2.8
Mansfield	Brick Kiln	57	2.8
Mansfield	Yeoman Hill	67	2.8
Newark and Sherwood	Ollerton	162	2.8
Ashfield	Jacksdale	57	2.7
Ashfield	Selston	107	2.7
Bassetlaw	Worksop East	102	2.7
Broxtowe	Stapleford South East	82	2.7
Mansfield	Meden	42	2.7
Ashfield	Huthwaite & Brierley	122	2.6
Ashfield	Skegby	107	2.6
Broxtowe	Chilwell West	132	2.6
Gedling	Cavendish	82	2.6
Gedling	Phoenix	97	2.6
Mansfield	Racecourse	57	2.6
Ashfield	Hucknall North	162	2.5
Mansfield	Sandhurst	52	2.5
Newark and Sherwood	Beacon	152	2.5
Ashfield	Kirkby Cross & Portland	67	2.4
Bassetlaw	East Retford North	87	2.4
Bassetlaw	Misterton	37	2.4
Bassetlaw	Worksop North East	87	2.4
Mansfield	Park Hall	47	2.4
Mansfield	Sherwood	47	2.4
Newark and Sherwood	Rainworth South & Blidworth	87	2.4
Rushcliffe	Nevile & Langar	37	2.4
Broxtowe	Beeston Central	107	2.3
Broxtowe	Beeston North	102	2.3
Bassetlaw	Clayworth	27	2.2
Gedling	Redhill	77	2.2
Mansfield	Maun Valley	42	2.2
Newark and Sherwood	Balderton South	72	2.2
Ashfield	Kingsway	42	2.1
Bassetlaw	Ranskill	32	2.1
Broxtowe	Beeston Rylands	72	2.1
Gedling	Colwick	42	2.1
Rushcliffe	Edwalton	52	2.1
Broxtowe	Brinsley	32	2
Newark and Sherwood	Edwinstowe & Clipstone	127	2
Rushcliffe	Cotgrave	97	2
Newark and Sherwood	Balderton North & Coddington	76	1.9
Rushcliffe	Lutterell	66	1.9
Bassetlaw	Beckingham	26	1.8
Broxtowe	Awsworth, Cossall & Trowell	56	1.8
Gedling	Calverton	86	1.8
Gedling	Porchester	96	1.8

		26	4.0
Mansfield	Newlands	36	1.8
Newark and Sherwood	Rainworth North & Rufford	81	1.8
Rushcliffe	Bingham East	56	1.8
Ashfield	Annesley & Kirkby Woodhouse The Dales	81	1.7
Ashfield		31	1.7
Gedling	Newstead Abbey	76 26	1.7
Mansfield	Ling Forest	26	1.7
Newark and Sherwood	Bilsthorpe	36	1.7
Rushcliffe	Ruddington	81	1.7
Rushcliffe	Trent Bridge	76	1.7
Ashfield	Sutton Junction & Harlow Wood	41	1.6
Bassetlaw	Welbeck	21	1.6
Broxtowe	Watnall & Nuthall West	46	1.6
Gedling	Gedling	66	1.6
Rushcliffe	Bingham West	51	1.6
Broxtowe	Greasley	56	1.5
Gedling	Plains	71	1.5
Rushcliffe	Keyworth & Wolds	66	1.5
Rushcliffe	Lady Bay	56	1.5
Ashfield	Ashfields	41	1.4
Ashfield	Underwood	26	1.4
Bassetlaw	Tuxford and Trent	36	1.4
Bassetlaw	Worksop North	86	1.4
Broxtowe	Beeston West	51	1.4
Broxtowe	Nuthall East & Strelley	46	1.4
Gedling	Woodthorpe	56	1.4
Newark and Sherwood	Southwell	71	1.4
Rushcliffe	Cropwell	21	1.4
Rushcliffe	Gotham	21	1.4
Rushcliffe	Radcliffe on Trent	61	1.4
Bassetlaw	Everton	21	1.3
Mansfield	Eakring	21	1.3
Newark and Sherwood	Farndon & Fernwood	51	1.3
Rushcliffe	Gamston North	21	1.3
Ashfield	Larwood	26	1.2
Broxtowe	Attenborough & Chilwell East	51	1.2
Broxtowe	Eastwood Hall	16	1.2
Mansfield	Manor	16	1.2
Newark and Sherwood	Collingham	36	1.2
Rushcliffe	Leake	56	1.2
Mansfield	Grange Farm	21	1.1
Rushcliffe	Musters	36	1.1
Bassetlaw	Sutton	21	1
Gedling	Dumbles	16	1
Gedling	Trent Valley	31	1
Mansfield	Holly	21	1
Mansfield	Kings Walk	21	1
Mansfield	Oakham	16	1
Bassetlaw	Blyth	10	0.9
Bassetlaw	Rampton	15	0.9
Bassetlaw	Sturton	10	0.9

Provtowo	Pramonto	40	0.0
Broxtowe	Bramcote		0.9
Broxtowe	Toton & Chilwell Meadows	50	0.9
Mansfield	Berry Hill	10	0.9
Mansfield	Lindhurst	15	0.9
Newark and Sherwood	Farnsfield	15	0.9
Newark and Sherwood	Muskham	15	0.9
Mansfield	Hornby	10	0.8
Newark and Sherwood	Lowdham	20	8.0
Newark and Sherwood	Sutton-on-Trent	15	8.0
Rushcliffe	Abbey	30	0.8
Rushcliffe	Cranmer	15	0.8
Rushcliffe	East Bridgford	15	0.8
Rushcliffe	Sutton Bonington	10	0.8
Newark and Sherwood	Dover Beck	10	0.7
Rushcliffe	Bunny	10	0.7
Rushcliffe	Compton Acres	25	0.7
Rushcliffe	Gamston South	15	0.7
Rushcliffe	Thoroton	10	0.7
Bassetlaw	East Markham	10	0.6
Newark and Sherwood	Trent	10	0.6
Rushcliffe	Tollerton	5	0.2