⅃ℰ℁℁ ⅃

Issue No. 05 (New Format)

Employment Bulletin

October 2019

Claimant Key Facts (monthly)	Employment Key Facts* (Jul 2018-Jun 2019)
Increase of 590 on previous month.	Economically active people – 414,700.
Jobless total now at 21,475.	Total in employment – 391,200.
> Claimant count rates in October 2019	Increase of 6,400 on previous period**.
(residence based):	In employment – employees: 335,100.
 United Kingdom – 2.90% East Midlands – 2.50% 	In employment – self-employed: 55,600.
 Nottinghamshire – 3.30% 	Total unemployed – 23,500.
 Notts County – 2.40% City – 4.20%. 	* Figures do not include Nottingham City. ** Figures are for rolling 4 quarters.
Claimant Counts	Employment Counts
As of October 2019, the Claimant Count for the Nottinghamshire region is 590 higher than it was a month ago. For the City, this equates to 9,595 claimants, whilst the County has 11,880, which is made up of 6,795 males and 5,080 females.	For the period of July 2018 to June 2019, Employment in Nottinghamshire totals 539,300. This is split between 148,100 individuals within the City and 391,200 across the remaining County, totalling 203,200 males and 188,000 females.
The claimant count also increased in all seven Local Authority Districts in the region, over the month. The largest increase was in Gedling, which saw a rise of 110 individuals, equalling a change of 6.92%. The smallest increase was Newark and Sherwood, which rose by only 5 individuals, or 0.32%.	Within the Districts , Rushcliffe has the highest percentage of those in employment aged between 16 to 64, with 79.40%. The lowest in the region is Nottingham, with a rating of 64.40%. Of these, Gedling has the highest percentage of employees aged 16-64, with 69.70%. Bassetlaw has the highest
Across the Districts gender wise, Ashfield has the greatest number of claimants with 2,270. This is broken down by 960 females and 1,310 males. The lowest is Rushcliffe with 940 claimants, made up of 405 females and 535 males.	self-employed rating, on 14.90%. Of the Parliamentary Constituencies , five of these have increased in comparison to quarter one. This includes Ashfield, which totals 46,600, Bassetlaw on 47,900, Broxtowe on 50,700, Gedling on 46,300, and
As for the Parliamentary Constituencies , claimants increased in all eight during October. The largest increase was in Gedling, with a rise of 95 over the	Sherwood on 46,700. Whilst Mansfield, Newark and Rushcliffe have decreased, with figures of 49,600, 52,000, and 51,400 respectively.
previous month, representing a 6.81% growth. The smallest was Newark, which rose by only 5 individuals, equalling 0.41%.	Gender wise, the Parliamentary Constituency of Ashfield has the greatest percentage of males aged 16-64 in employment, on 83.90%. Rushcliffe has the
Compared to a year ago, the rates of change across Parliamentary Constituencies range from 17.10%	most females in employment for the same aged band, with a rating of 78.70%.
in Bassetlaw, to 76.92% in Rushcliffe. The average rate of change across all eight areas is 52.51%.	Comparatively, against the previous quarter, three of the four TTWA's have increased the number of
Additionally, against the previous month, all four of the TTWA's have increased their claimant numbers. Nottingham saw the largest growth, increasing by 520 individuals, or 3.18%. The lowest was in Worksop and Retford, where an increase of 20 claimants was seen, equalling an increase of 1.00%.	individuals in employment in their respective regions. This includes Lincoln on 77.80%, an increase of 2.20%, Nottingham on 73.00%, up 1.60%, and Worksop and Retford on 74.80%, up 1.50%. Mansfield has seen a marginal decrease of 0.90%, with an employment rating of 73.10%.

For general enquires – <u>chris.williams@nottscc.gov.uk</u>. For previous editions – <u>ross.scott@nottscc.gov.uk</u>.

Nottinghamshire

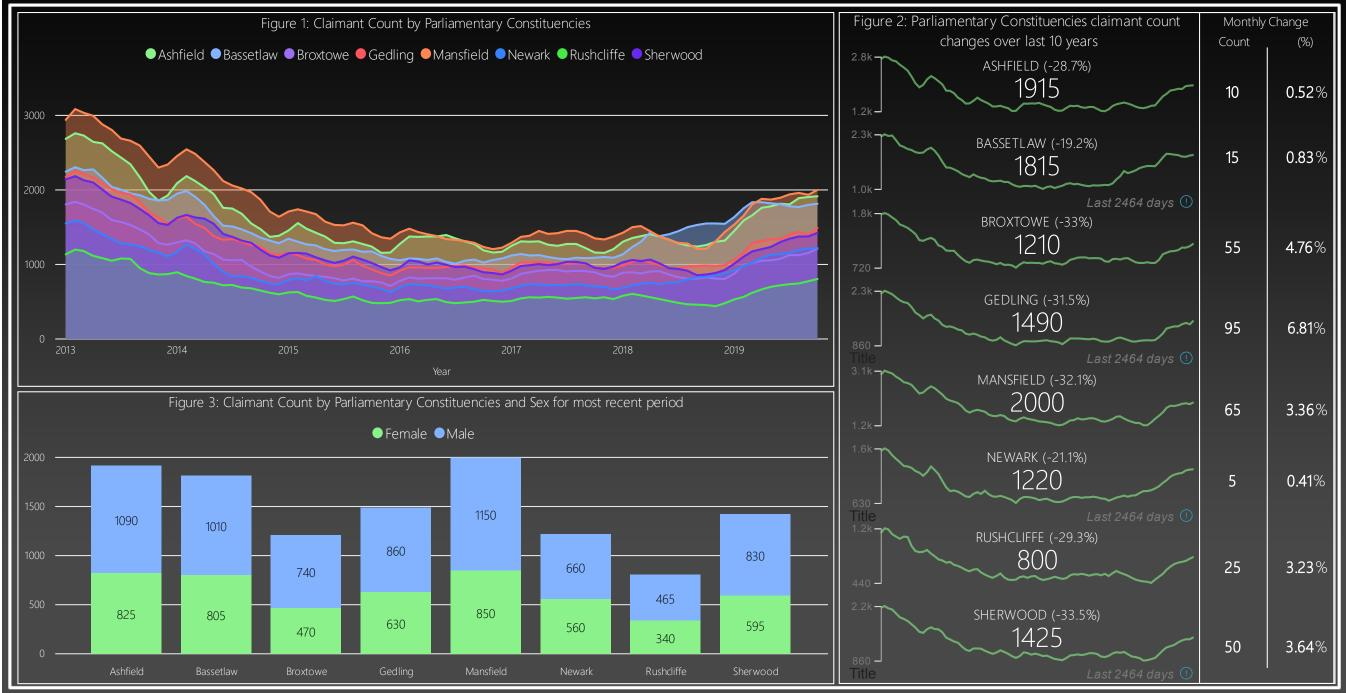
County Council

Claimants by Local Authority





Claimants by Parliamentary Constituencies





Nottinghamshire County Council

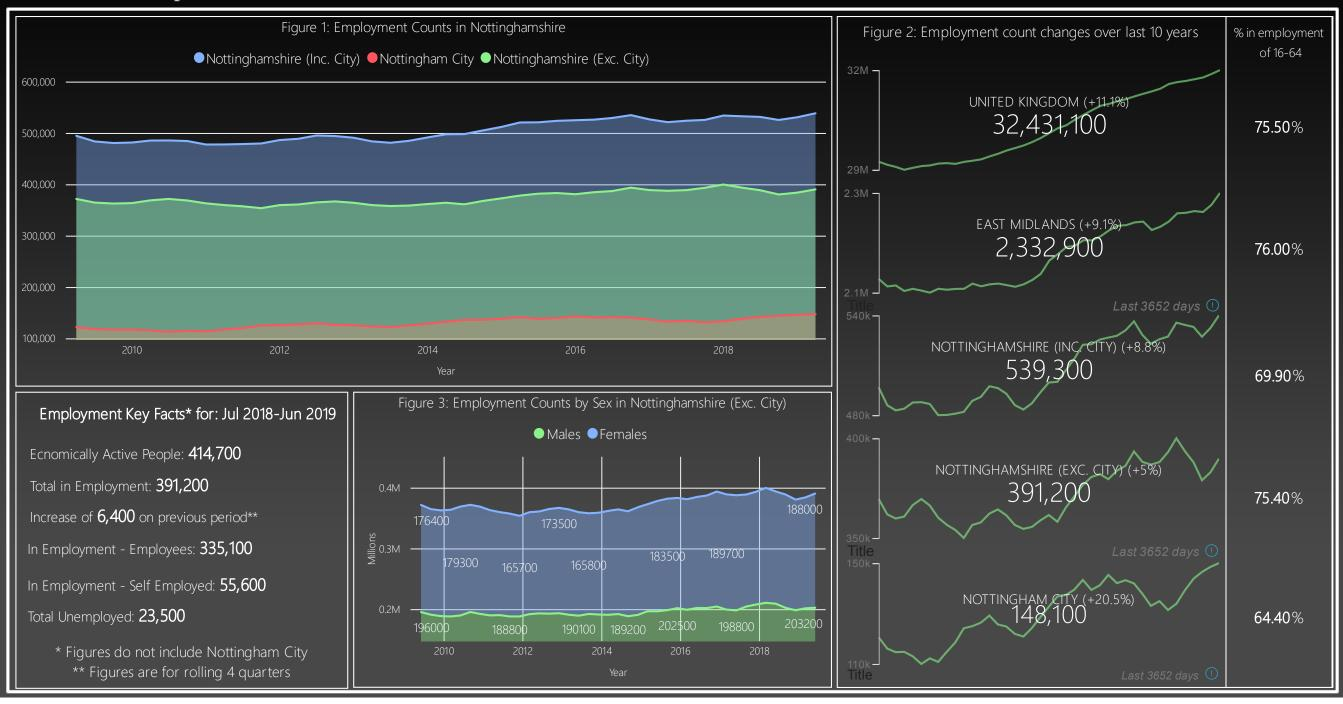
Claimants by Travel To Work Areas



Nottinghamshire

County Council

Employment Counts



Nottinghamshire

County Council

Employment by Local Authority



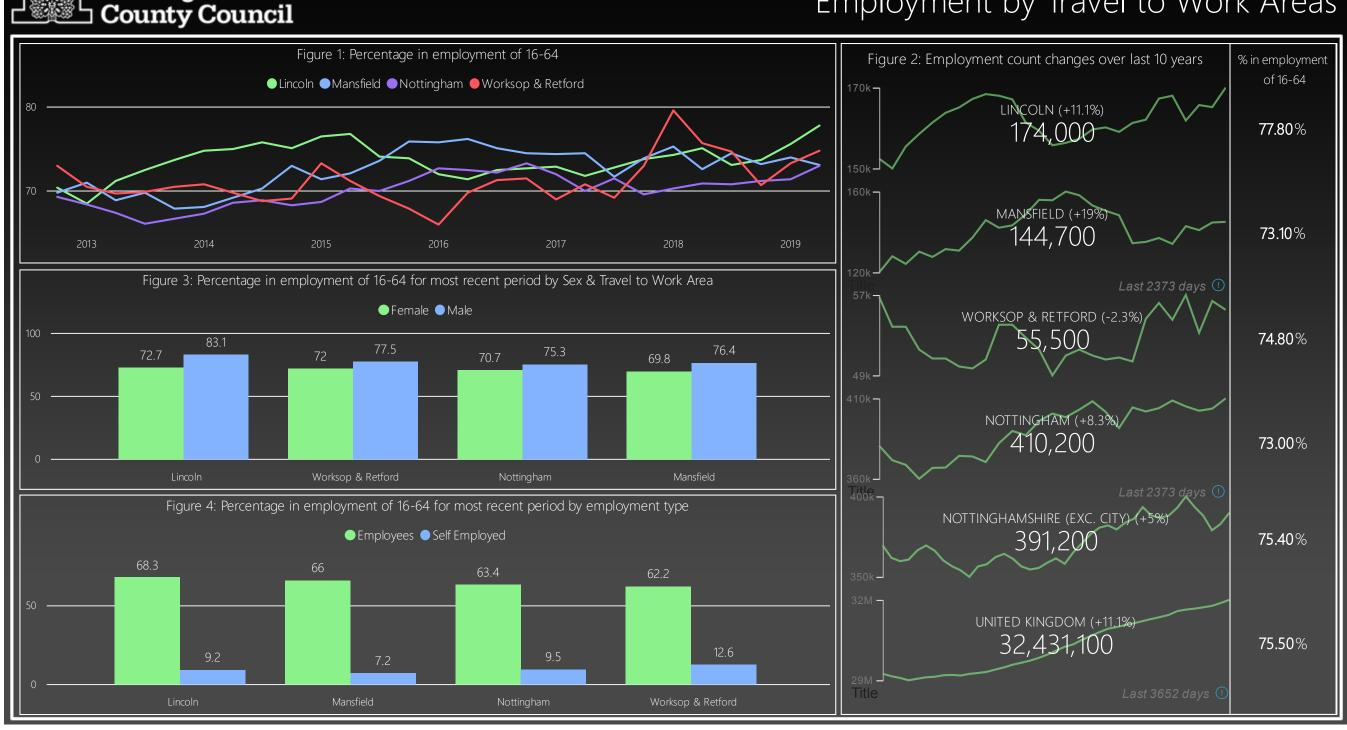
Nottinghamshire County Council

Employment by Parliamentary Constituencies



Nottinghamshire

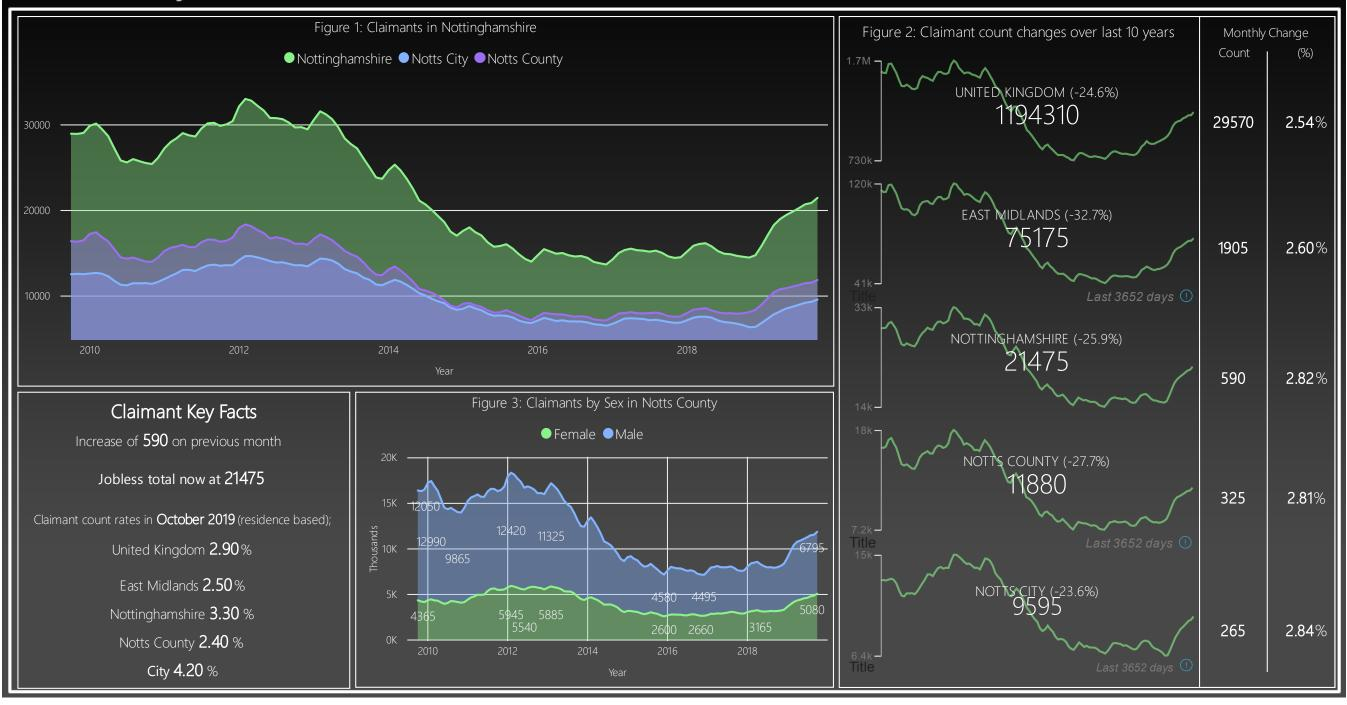
Employment by Travel to Work Areas

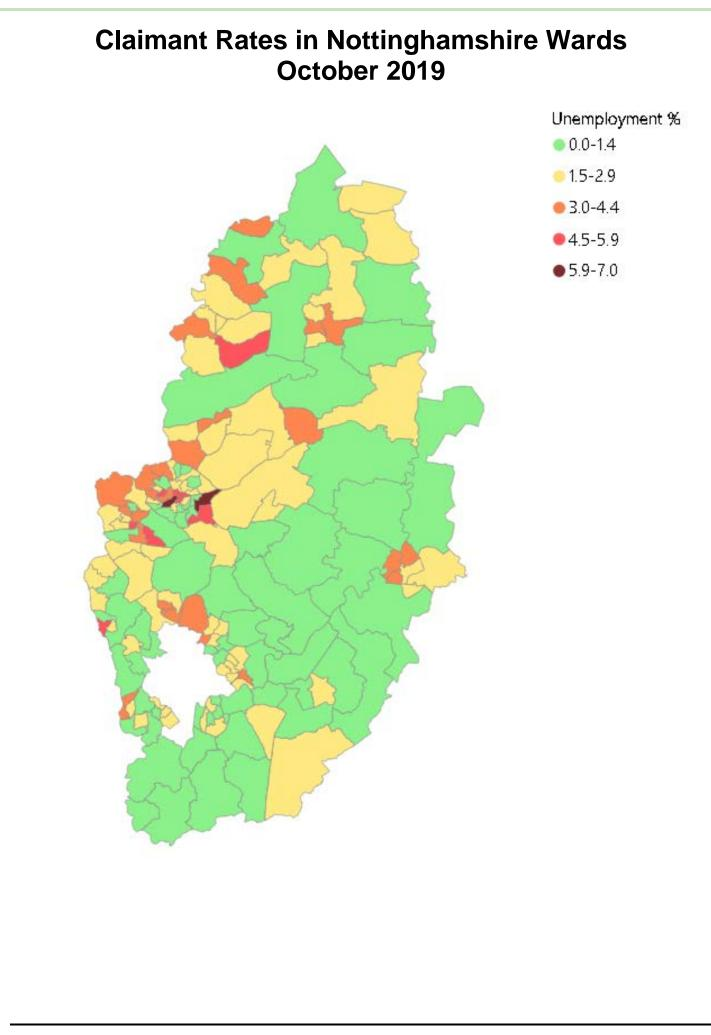


Nottinghamshire

County Council

Claimant Counts





** PERSONS ** NOTTINGHAMSHIRE WARD UNEMPLOYMENT ESTIMATES - OCTOBER 2019 WARD RATES RANKED IN DESCENDING ORDER

District	Ward	Number	EST. %
Mansfield	Oak Tree	137	7
Mansfield	Newgate	136	6.2
Mansfield	Broomhill	130	5.9
Mansfield	Ransom Wood	115	5.8
Broxtowe	Eastwood St Mary's	170	5.7
Mansfield	Portland	110	5.6
Ashfield	Abbey Hill	115	5.3
Ashfield	Leamington	140	5.3
Mansfield	Carr Bank	120	5.1
Bassetlaw	Worksop South East	280	5
Ashfield	Carsic	129	4.9
Mansfield	Ladybrook	119	4.7
Gedling	Netherfield	174	4.6
Broxtowe	Stapleford North	129	4.3
Ashfield	Summit	194	4.2
Ashfield	Central & New Cross	219	4.1
Bassetlaw	Harworth	209	4.1
Newark and Sherwood	Devon	249	4
Mansfield	Woodhouse	88	3.9
Newark and Sherwood	Castle	88	3.9
Newark and Sherwood	Bridge	193	3.8
Ashfield	Hucknall South	188	3.7
Gedling	Daybrook	153	3.6
Mansfield	Market Warsop	83	3.6
Mansfield	Woodlands	63	3.6
Mansfield	Bull Farm and Pleasley Hill	83	3.5
Ashfield	Stanton Hill & Teversal	73	3.4
Bassetlaw	Worksop North West	188	3.4
Ashfield	Hucknall Central	153	3.3
Bassetlaw	East Retford East	138	3.3
Bassetlaw	Langold	58	3.3
Bassetlaw	Worksop South	148	3.3
Newark and Sherwood	Boughton	68	3.3
Gedling	Ernehale	128	3.2
Mansfield	Penniment	58	3.2
Bassetlaw	Worksop East	118	3.1
Broxtowe	Stapleford South East	98	3.1
Mansfield	Netherfield	53	3.1
Bassetlaw	East Retford West	97	2.9
Broxtowe	Eastwood Hilltop	97	2.9
Broxtowe	Kimberley	127	2.9
Gedling	Bestwood St Albans	107	2.9
Gedling	Carlton	107	2.9
Mansfield	Abbott	42	2.9
Ashfield	Hucknall West	162	2.8
Gedling	Carlton Hill	172	2.8
Mansfield	Meden	42	2.8

Newark and Sherwood	Ollerton	157	2.8
Ashfield	Huthwaite & Brierley	127	2.7
Ashfield	Jacksdale	62	2.7
Bassetlaw	East Retford South	82	2.7
Gedling	Coppice	107	2.7
Gedling	Phoenix	97	2.7
Mansfield	Peafields	47	2.7
Ashfield	Selston	102	2.6
Broxtowe	Beeston North	112	2.6
Broxtowe	Stapleford South West	102	2.6
Mansfield	Park Hall	52	2.6
Mansfield	Sandhurst	57	2.6
Newark and Sherwood	Beacon	152	2.6
Newark and Sherwood	Rainworth South & Blidworth	97	2.6
Ashfield	Hucknall North	167	2.5
Ashfield	Kirkby Cross & Portland	67	2.5
Bassetlaw	Carlton	82	2.5
Bassetlaw	Worksop North East	87	2.5
Gedling	Cavendish	77	2.5
Mansfield	Yeoman Hill	62	2.5
Ashfield	Skegby	102	2.4
Ashfield	St Mary's	57	2.4
Gedling	Redhill	87	2.4
Mansfield	Brick Kiln	52	2.4
Broxtowe	Chilwell West	117	2.3
Mansfield	Kingsway	42	2.3
Mansfield	Warsop Carrs	57	2.3
Newark and Sherwood	Balderton South	72	2.3
Bassetlaw	East Retford North	82	2.2
Bassetlaw	Misterton	37	2.2
Broxtowe	Beeston Central	97	2.2
Broxtowe	Beeston Rylands	77	2.2
Mansfield	Racecourse	47	2.2
Rushcliffe	Nevile & Langar	37	2.2
Gedling	Colwick	42	2.1
Bassetlaw	Beckingham	27	2
Bassetlaw	Ranskill	27	2
Rushcliffe	Cotgrave	97	2
Ashfield	Kingsway	41	1.9
Newark and Sherwood	Rainworth North & Rufford	81	1.9
Rushcliffe	Edwalton	46	1.9
Rushcliffe	Lutterell	66	1.9
Bassetlaw	Clayworth	21	1.8
Broxtowe	Brinsley	26	1.8
Gedling	Newstead Abbey	81	1.8
Mansfield	Maun Valley	36	1.8
Mansfield	Sherwood	36	1.8
Rushcliffe	Bingham East	56	1.8
Ashfield	Ashfields	51	1.7
Broxtowe	Greasley	66	1.7
Gedling	Gedling	71	1.7

Mansfield	Newlands	36	1.7
Newark and Sherwood	Bilsthorpe	36	1.7
Newark and Sherwood	Edwinstowe & Clipstone	111	1.7
Rushcliffe	Bingham West	56	1.7
Rushcliffe	Trent Bridge	76	1.7
Ashfield	Annesley & Kirkby Woodhouse	76	1.6
Bassetlaw	Welbeck	21	1.6
Bassetlaw	Worksop North	101	1.6
Gedling	Calverton	81	1.6
Gedling	Plains	76	1.6
Gedling	Porchester	81	1.6
Mansfield	Manor	21	1.6
Newark and Sherwood	Balderton North & Coddington	66	1.6
Rushcliffe	Lady Bay	61	1.6
Broxtowe	Awsworth, Cossall & Trowell	46	1.5
Gedling	Woodthorpe	61	1.5
Mansfield	Eakring	26	1.5
Rushcliffe	Radcliffe on Trent	66	1.5
Rushcliffe	Ruddington	71	1.5
Ashfield	Sutton Junction & Harlow Wood	36	1.4
Ashfield	The Dales	26	1.4
Bassetlaw	Tuxford and Trent	36	1.4
Broxtowe	Nuthall East & Strelley	46	1.4
Broxtowe	Watnall & Nuthall West	36	1.3
Mansfield	Ling Forest	21	1.3
Newark and Sherwood	Collingham	41	1.3
Newark and Sherwood	Farndon & Fernwood	56	1.3
Newark and Sherwood	Southwell	66	1.3
Rushcliffe	Cropwell	21	1.3
Rushcliffe	Gotham	21	1.3
Rushcliffe	Keyworth & Wolds	56	1.3
Broxtowe	Beeston West	46	1.2
Broxtowe	Bramcote	51	1.2
Broxtowe	Attenborough & Chilwell East	46	1.1
Broxtowe	Eastwood Hall	16	1.1
Gedling	Trent Valley	31	1.1
Mansfield	, Oakham	21	1.1
Rushcliffe	Gamston North	21	1.1
Rushcliffe	Leake	51	1.1
Ashfield	Larwood	26	1
Bassetlaw	Everton	16	1
Bassetlaw	Rampton	16	1
Mansfield	Grange Farm	16	1
Mansfield	Kings Walk	21	1
Rushcliffe	Musters	36	1
Bassetlaw	Blyth	10	0.9
Gedling	Dumbles	15	0.9
Mansfield	Holly	20	0.9
Mansfield	Lindhurst	15	0.9
Rushcliffe	Abbey	30	0.9
Rushcliffe	Cranmer	20	0.9
		-	-

Ashfield	Underwood	15	0.8
Bassetlaw	East Markham	10	0.8
Bassetlaw	Sturton	10	0.8
Broxtowe	Toton & Chilwell Meadows	40	0.8
Mansfield	Hornby	10	0.8
Rushcliffe	Compton Acres	25	0.8
Rushcliffe	Sutton Bonington	10	0.8
Bassetlaw	Sutton	15	0.7
Mansfield	Berry Hill	10	0.7
Newark and Sherwood	Farnsfield	10	0.7
Newark and Sherwood	Lowdham	15	0.7
Newark and Sherwood	Muskham	15	0.7
Rushcliffe	East Bridgford	10	0.7
Rushcliffe	Gamston South	15	0.7
Newark and Sherwood	Dover Beck	10	0.6
Newark and Sherwood	Sutton-on-Trent	10	0.6
Newark and Sherwood	Trent	10	0.6
Rushcliffe	Thoroton	10	0.6
Rushcliffe	Bunny	5	0.5
Rushcliffe	Tollerton	5	0.5