Employment Bulletin

Issue No. 04 (New Format)

September 2019

Nottinghamshire Overview

1. Claimant Counts

As of September 2019, the claimant count for the Nottinghamshire region totals 20,990. This is 6,285 more than it was a year ago and represents a rate of 3.20% which, in comparison to the East Midlands region, is 0.70% higher.

For the City and the County, this equates to a total of 9,385 and 11,605 claimants respectively, with rates of 4.10% and 2.30%.

Across Nottinghamshire, an overall increase of 275 has been seen against the previous month.

2. Claimant Counts by Districts

The claimant count increased in five of the seven Local Authority Districts in the region over the month. The largest increase was in Newark and Sherwood, which saw a rise of 50, equalling a change of 3.24%.

This is followed by Bassetlaw and Broxtowe, both of which increased by 30 individuals, totalling 1.63% and 2.09% respectively. Gedling and Mansfield saw decreases of 20 and 15 individuals respectively.

Regarding gender, Broxtowe has the greatest number of male claimants' percentage wise, with 890 individuals totalling 60.75%. Newark & Sherwood has the most female claimants by percentage, with 710 claimants, or 44.51%.

3. Claimant Counts **Parliamentary** bv Constituencies

Claimants increased in six of the Parliamentary Constituencies in the region during September. The largest increase was in Bassetlaw, Broxtowe and Newark, which all increased by 35.

Over the year, the rates of change range from 17.97% in Bassetlaw, to 67.39% in Rushcliffe. The average rate of change across all eight Constituencies is 49.61%.

Key Facts

- Increase of 275 on previous month.
- Jobless total now at 20,990.
- Claimant count rates in September 2019 (residence based);
 - United Kingdom 2.80%
 - East Midlands 2.50%
 - Nottinghamshire 3.20%
 - Notts County 2.30%
 - o City 4.10%.

4. Claimant Counts by Travel To Work Area (TTWA)

Compared to a year ago, all four of the TTWA's in the region have increased their claimant numbers. The largest change is Mansfield, with an increase of 58.90%. This is followed by Nottingham with 37.00%, Lincoln with 32.80% and Worksop & Retford with 16.20%.

Against the previous month, Worksop saw the largest growth in unemployment, increasing by 2.04%. This is followed by Nottingham on 1.20% and Mansfield on 0.60%. Lincoln decreased by 0.58%.

As of September this year, Nottingham continues to have the greatest percentage of male claimants, on 61%. For female claimants, Worksop & Retford leads the way on 44%.

5. Claimant Rates by Ward

Of the wards within the Nottinghamshire area, Oak Tree, which is within the Mansfield district. continues to have the highest percentile of claimants with 136, representing 6.90% of its 16-64 workforce population.

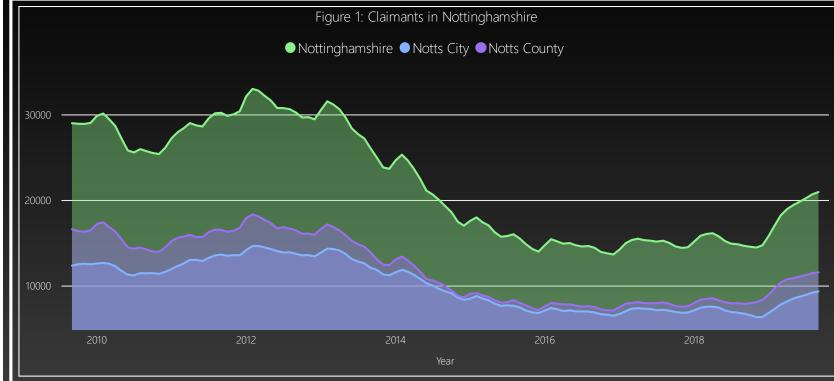
Comparatively, Tollerton, within the Rushcliffe district, has the lowest rate, with there being 5 claimants, totalling 0.50% of its 16-64 workforce population.

For general enquires – chris.williams@nottscc.gov.uk. For previous editions – ross.scott@nottscc.gov.uk.

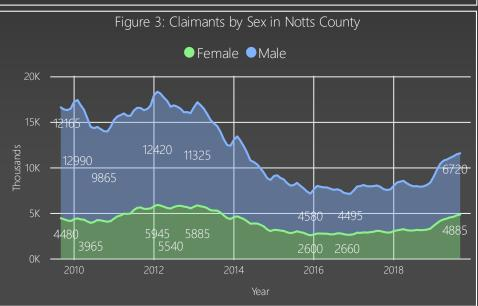


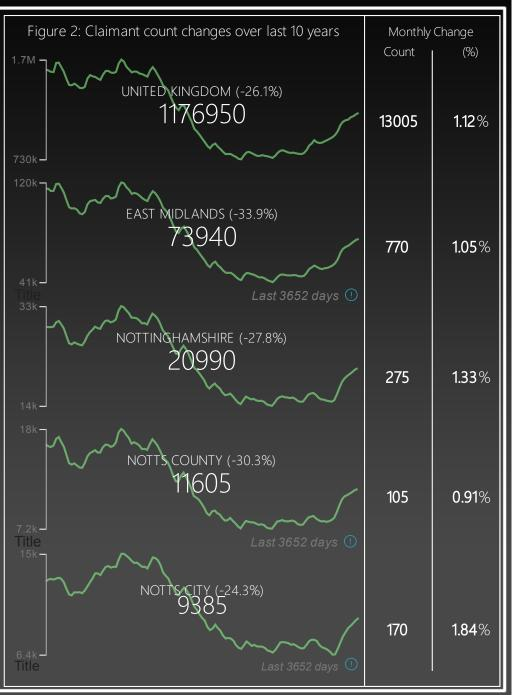
Nottinghamshire County Council

Claimant Counts





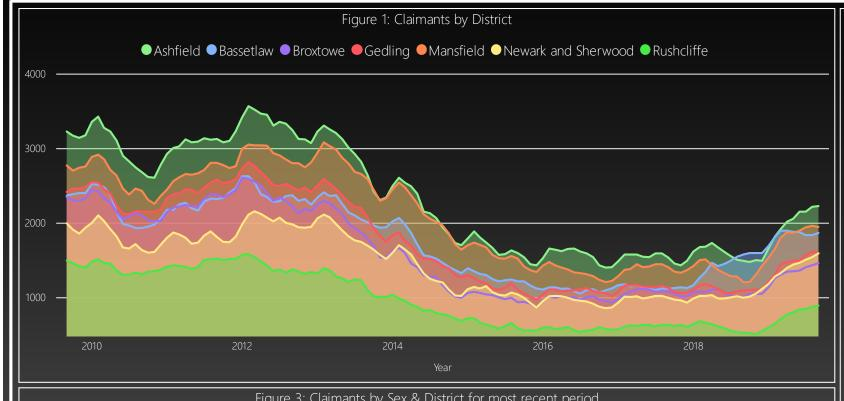


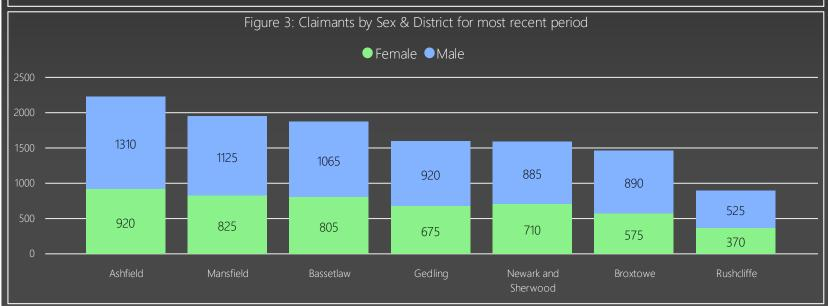




Nottinghamshire County Council

Claimants by District



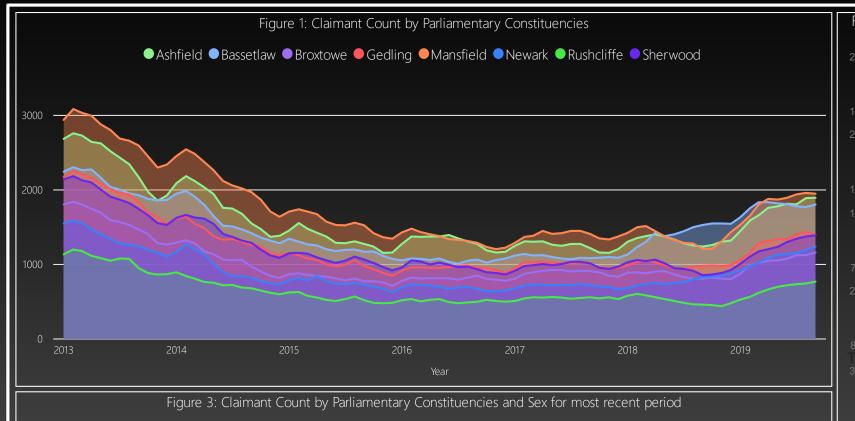


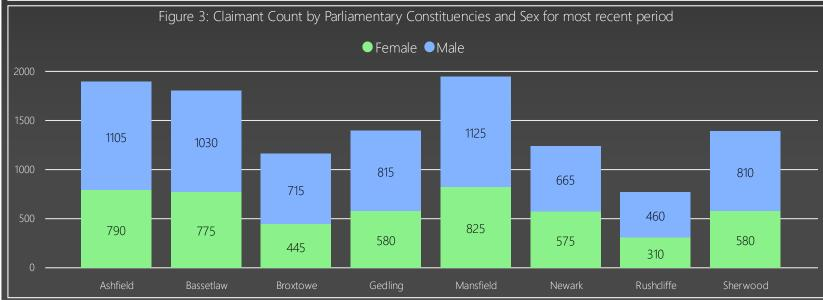


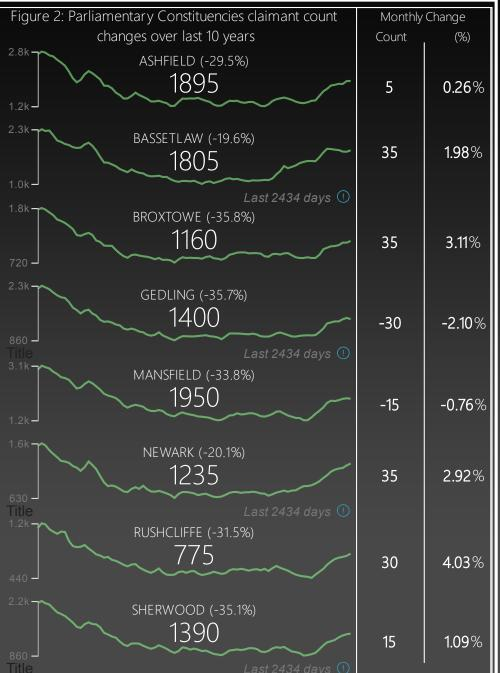


Nottinghamshire County Council

Claimants by Parliamentary Constituencies



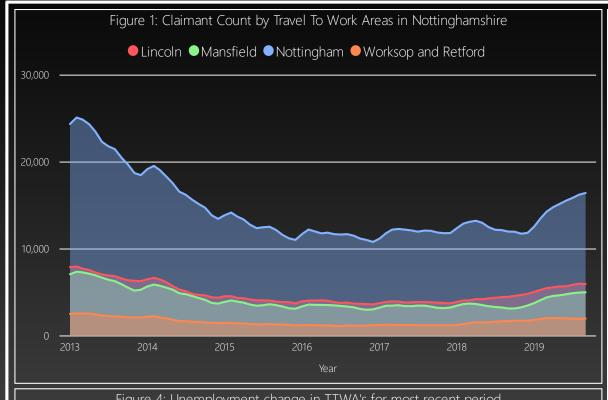


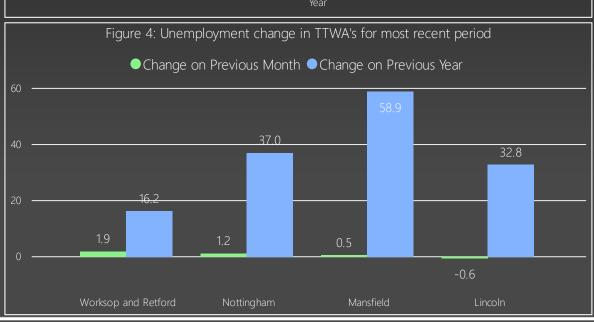


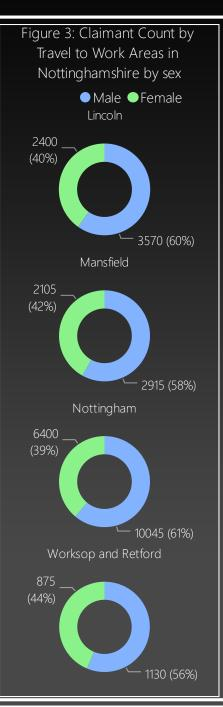


Nottinghamshire County Council

Claimants by Travel To Work Areas

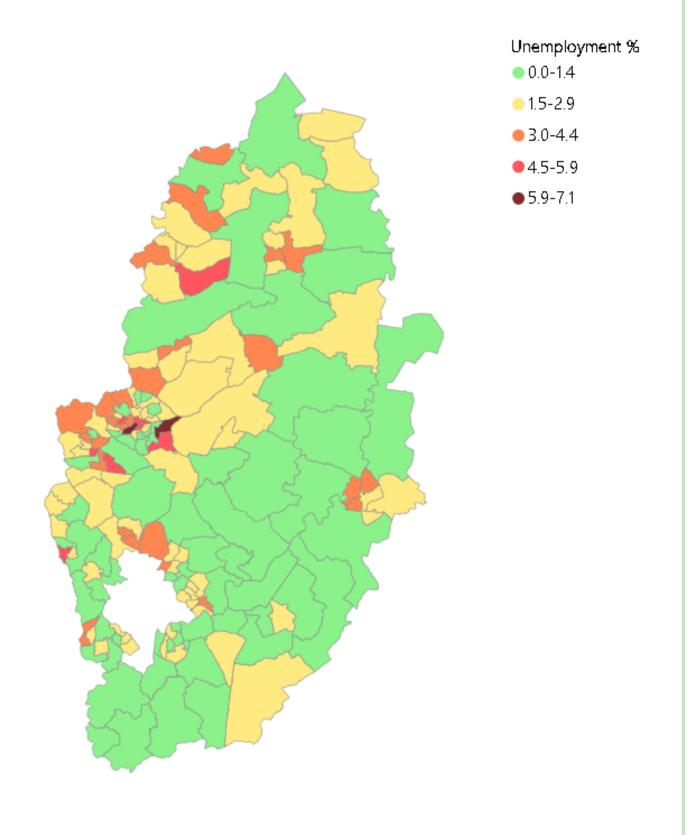








Unemployment Rates in Nottinghamshire Wards September 2019



** PERSONS ** NOTTINGHAMSHIRE WARD UNEMPLOYMENT ESTIMATES - SEPTEMBER 2019 WARD RATES RANKED IN DESCENDING ORDER

District	Ward	Number	EST. %
Mansfield	Oak Tree	136	6.9
Mansfield	Portland	126	6.2
Mansfield	Ransom Wood	115	5.8
Mansfield	Newgate	120	5.6
Broxtowe	Eastwood St Mary's	165	5.5
Mansfield	Broomhill	125	5.5
Ashfield	Leamington	140	5.2
Ashfield	Abbey Hill	110	5.1
Bassetlaw	Worksop South East	274	4.9
Mansfield	Carr Bank	119	4.9
Ashfield	Carsic	114	4.4
Gedling	Netherfield	169	4.4
Mansfield	Ladybrook	114	4.4
Ashfield	Summit	199	4.3
Newark and Sherwood	Bridge	224	4.3
Bassetlaw	Harworth	209	4.2
Ashfield	Central & New Cross	224	4.1
Mansfield	Woodhouse	94	4.1
Newark and Sherwood	Devon	238	3.9
Bassetlaw	Langold	63	3.8
Broxtowe	Stapleford North	113	3.8
Newark and Sherwood	Castle	88	3.8
Ashfield	Stanton Hill & Teversal	78	3.7
Mansfield	Woodlands	63	3.7
Newark and Sherwood	Boughton	73	3.6
Bassetlaw	Worksop North West	188	3.5
Ashfield	Hucknall Central	158	3.4
Ashfield	Hucknall South	173	3.4
Gedling	Daybrook	143	3.4
Mansfield	Penniment	63	3.4
Bassetlaw	East Retford East	138	3.3
Mansfield	Bull Farm and Pleasley Hill	73	3.3
Gedling	Ernehale	123	3.2
Mansfield	Market Warsop	73	3.2
Broxtowe	Eastwood Hilltop	103	3.1
Bassetlaw	Worksop East	113	3
Ashfield	Jacksdale	67	2.9
Bassetlaw	Worksop South	127	2.9
Gedling	Carlton	107	2.9
Mansfield	Meden	47	2.9
Mansfield	Netherfield	52	2.9
Ashfield	Hucknall West	167	2.8
Broxtowe	Kimberley	122	2.8
Broxtowe	Stapleford South East	87	2.8
Broxtowe	Stapleford South West	107	2.8
Gedling	Bestwood St Albans	102	2.8
Bassetlaw	East Retford South	82	2.7

Danastlavi	Foot Dotford Most	02	2.7
Bassetlaw Newark and Sharwood	East Retford West Ollerton	92	2.7
Newark and Sherwood Ashfield		152 102	2.7
Bassetlaw	Selston Carlton	82	2.6
Bassetlaw			2.6
	Worksop North East	92	2.6
Gedling	Carlton Hill Redhill	157	2.6
Gedling Newark and Sherwood		92	2.6
	Beacon	152	2.6
Ashfield	Huthwaite & Brierley	117	2.5
Broxtowe	Beeston North	107	2.5
Broxtowe	Chilwell West	127	2.5
Gedling	Coppice	97	2.5
Mansfield	Brick Kiln Peafields	52	2.5
Mansfield Mansfield		47	2.5
	Yeoman Hill Hucknall North	57	2.5
Ashfield		157	2.4
Ashfield	Skegby	102	2.4
Mansfield	Sandhurst	52	2.4
Newark and Sherwood	Balderton South	77	2.4
Gedling	Phoenix	82	2.3
Mansfield	Abbott	32	2.3
Mansfield	Racecourse	52	2.3
Newark and Sherwood	Rainworth South & Blidworth	82	2.3
Ashfield	Kirkby Cross & Portland	62	2.2
Ashfield	St Mary's	52	2.2
Bassetlaw	Beckingham	32	2.2
Bassetlaw	East Retford North	82	2.2
Bassetlaw	Misterton	37	2.2
Broxtowe	Beeston Central	97	2.2
Broxtowe	Beeston Rylands	72	2.2
Gedling	Cavendish	72	2.2
Broxtowe	Brinsley	32	2.1
Mansfield	Kingsway	42	2.1
Mansfield	Park Hall	42	2.1
Mansfield	Sherwood	42	2.1
Mansfield	Warsop Carrs	52	2.1
Gedling	Colwick	42	2
Rushcliffe	Cotgrave	92	2
Rushcliffe	Nevile & Langar	31	1.9
Ashfield	Annesley & Kirkby Woodhouse	81	1.8
Bassetlaw	Clayworth	21	1.8
Newark and Sherwood	Bilsthorpe	41	1.8
Newark and Sherwood	Edwinstowe & Clipstone	121	1.8
Rushcliffe	Edwalton	46	1.8
Rushcliffe	Lutterell	61	1.8
Ashfield	Kingsway	36	1.7
Ashfield	The Dales	31	1.7
Bassetlaw	Ranskill	26	1.7
Gedling	Gedling	71	1.7
Gedling	Newstead Abbey	76	1.7
Mansfield	Eakring	31	1.7

Mansfield	Maun Valley	36	1.7
Mansfield	Newlands	36	1.7
Newark and Sherwood	Balderton North & Coddington	71	1.7
Newark and Sherwood	Rainworth North & Rufford	76	1.7
Rushcliffe	Bingham East	51	1.7
Rushcliffe	Trent Bridge	76	1.7
Bassetlaw	Tuxford and Trent	41	1.6
Bassetlaw	Worksop North	96	1.6
Gedling	Calverton	76	1.6
Ashfield	Ashfields	41	1.5
Broxtowe	Greasley	56	1.5
Mansfield	Ling Forest	21	1.5
Mansfield	Manor	21	1.5
Rushcliffe	Bingham West	46	1.5
Rushcliffe	Lady Bay	56	1.5
Bassetlaw	Welbeck	16	1.4
Broxtowe	Awsworth, Cossall & Trowell	41	1.4
Gedling	Plains	66	1.4
Gedling	Woodthorpe	51	1.4
Rushcliffe	Radcliffe on Trent	61	1.4
Rushcliffe	Ruddington	66	1.4
Ashfield	Larwood	31	1.3
Ashfield	Sutton Junction & Harlow Wood	31	1.3
Broxtowe	Nuthall East & Strelley	46	1.3
Gedling	Porchester	66	1.3
Newark and Sherwood	Collingham	36	1.3
Newark and Sherwood	Southwell	66	1.3
Rushcliffe	Keyworth & Wolds	56	1.3
Bassetlaw	Rampton	16	1.2
Broxtowe	Beeston West	46	1.2
Broxtowe	Eastwood Hall	21	1.2
Broxtowe	Watnall & Nuthall West	36	1.2
Newark and Sherwood	Farndon & Fernwood	51	1.2
Broxtowe	Bramcote	46	1.1
Mansfield	Oakham	21	1.1
Rushcliffe	Cropwell	16	1.1
Rushcliffe	Gotham	16	1.1
Bassetlaw	Everton	16	1
Bassetlaw	Sutton	26	1
Broxtowe	Attenborough & Chilwell East	46	1
Gedling	Dumbles	16	1
Mansfield	Kings Walk	21	1
Rushcliffe	Gamston South	21	1
Rushcliffe	Leake	46	1
Bassetlaw	Blyth	10	0.9
Bassetlaw	Sturton	15	0.9
Gedling	Trent Valley	25	0.9
Mansfield	Grange Farm	15	0.9
Mansfield	Holly	20	0.9
Mansfield	Lindhurst	15	0.9
Rushcliffe	Compton Acres	30	0.9
	•		

Rushcliffe	East Bridgford	15	0.9
Rushcliffe	Gamston North	15	0.9
Rushcliffe	Musters	30	0.9
Mansfield	Hornby	10	0.8
Newark and Sherwood	Farnsfield	10	0.8
Newark and Sherwood	Sutton-on-Trent	15	0.8
Rushcliffe	Sutton Bonington	10	0.8
Ashfield	Underwood	10	0.7
Bassetlaw	East Markham	10	0.7
Newark and Sherwood	Muskham	15	0.7
Newark and Sherwood	Trent	10	0.7
Rushcliffe	Abbey	25	0.7
Rushcliffe	Thoroton	10	0.7
Broxtowe	Toton & Chilwell Meadows	35	0.6
Mansfield	Berry Hill	5	0.6
Newark and Sherwood	Dover Beck	10	0.6
Newark and Sherwood	Lowdham	15	0.6
Rushcliffe	Bunny	10	0.5
Rushcliffe	Cranmer	10	0.5
Rushcliffe	Tollerton	5	0.5