

Employment Bulletin

Issue No. 03 (New Format)

August 2019

Nottinghamshire Overview

1. Claimant Counts

As of August 2019, the claimant count for the Nottinghamshire region totals 20,855. This is 5,965 more than it was a year ago and represents a rate of 3.15% which, in comparison to the East Midlands region, is 0.65% higher.

For the City and the County, this equates to a total of 9,265 and 11,590 claimants respectively, with rates of 4.00% and 2.30%.

Across Nottinghamshire, an overall increase of 595 has been seen against the previous month.

2. Claimant Counts by Districts

The claimant count increased in all seven Local Authority Districts in the region over the month. The largest increase was in Ashfield, which saw a rise of 75, equalling a change of 3.48%.

This is followed by Gedling which increased by 55 individuals, totalling 3.49%. The smallest increase was Bassetlaw which rose by 25 individuals, or 1.36%.

Regarding gender, Broxtowe has the greatest number of male claimants' percentage wise, with 875 individuals totalling 60.76%. Newark & Sherwood has the most female claimants by percentage, with 700 claimants, or 44.86%.

3. Claimant Counts by **Parliamentary Constituencies**

Claimants increased in all eight of the Parliamentary Constituencies in the region during August. The largest increase was in Ashfield with an increase of 85 over the previous month, representing a 4.71% rise.

Over the year, the rates of change range from 19.33% in Bassetlaw, to 63.37% in Rushcliffe. The average rate of change across all eight Constituencies is 47.55%.

Key Facts

- Increase of 595 on previous month.
- Jobless total now at 20,855.
- > Claimant count rates in August 2019 (residence based);
 - United Kingdom 2.80%
 - East Midlands 2.50%
 - Nottinghamshire 3.15%
 - Notts County 2.30%
 - o City 4.00%.

4. Claimant Counts by Travel To Work Area (TTWA)

Compared to a year ago, all four of the TTWA's in the region have increased their claimant numbers. The largest change is Mansfield, with an increase of 53.40%. This is followed by Lincoln with 35.00%, Nottingham with 34.50% and Worksop & Retford with 18.10%.

Against the previous month, Nottingham saw the largest growth in unemployment, increasing by 3.10%. This is followed by Lincoln on 2.70%, Mansfield on 2.10% and lastly Worksop & Retford, which increased by 0.10%.

As of August this year, Nottingham continues to have the greatest percentage of male claimants, on 62%. For female claimants, Worksop & Retford leads the way on 43%.

5. Claimant Rates by Ward

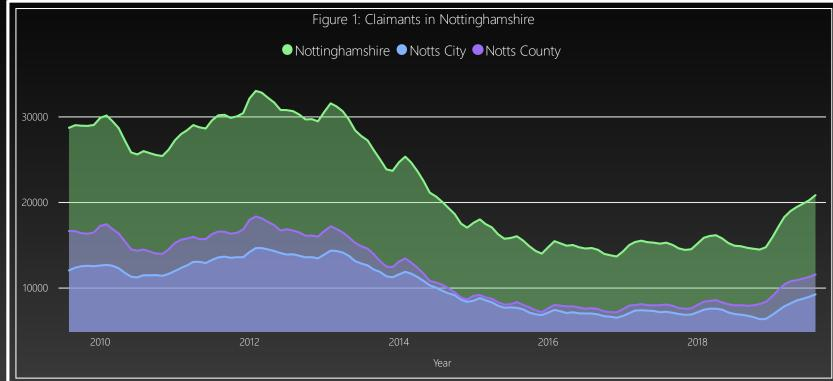
Of the wards within the Nottinghamshire area, Oak Tree, which is within the Mansfield district. continues to have the highest percentile of claimants with 131, representing 6.80% of its 16-64 workforce population.

Comparatively, Bunny, within the Rushcliffe district, has the lowest rate, with there being no new claimants during this period.

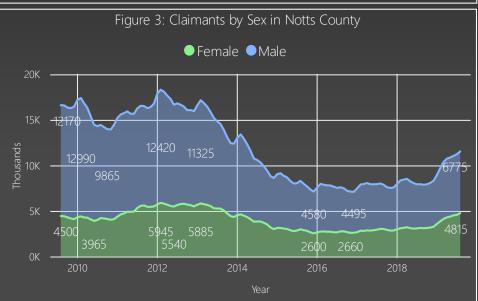


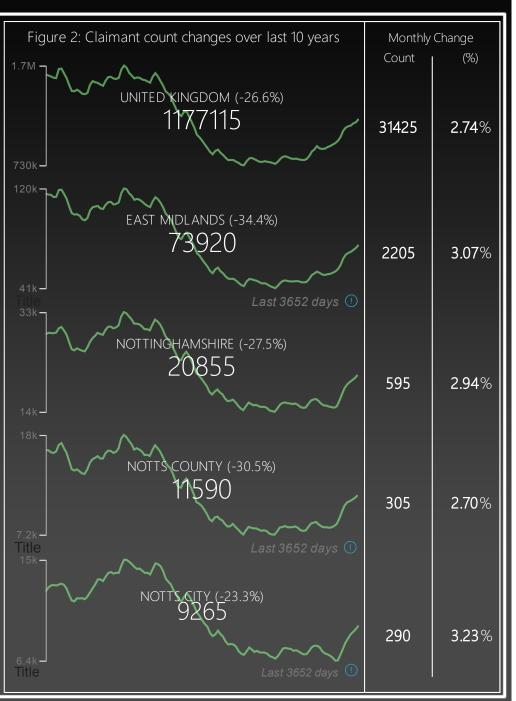
Nottinghamshire County Council

Claimant Counts





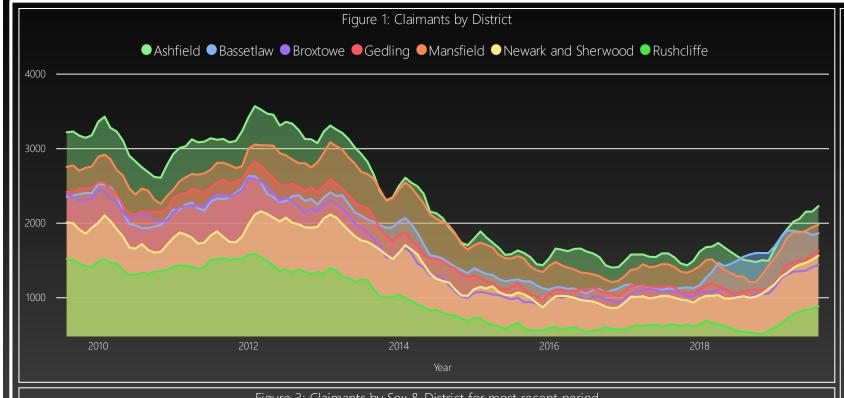


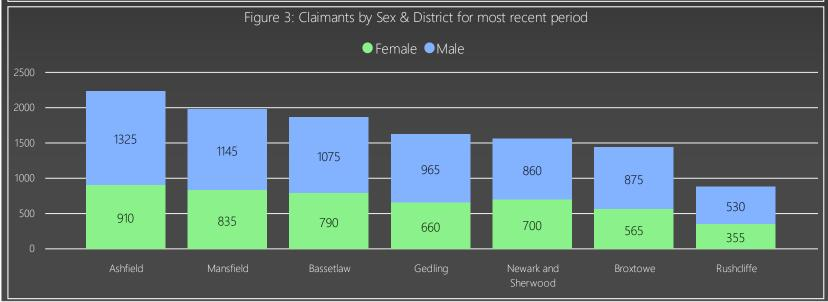




Nottinghamshire County Council

Claimants by District









Nottinghamshire County Council

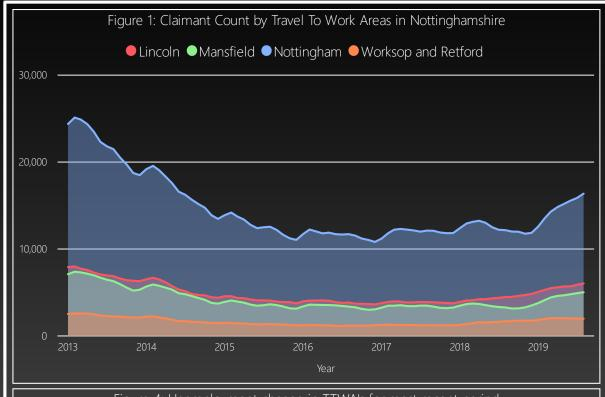
Claimants by Parliamentary Constituencies

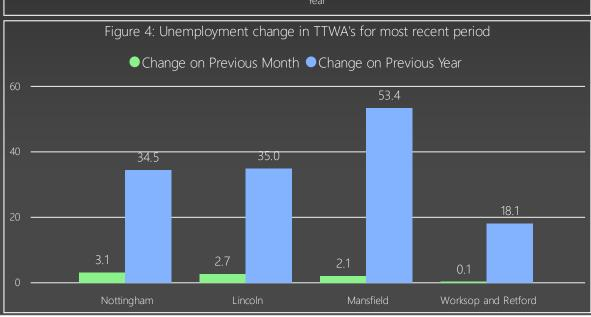


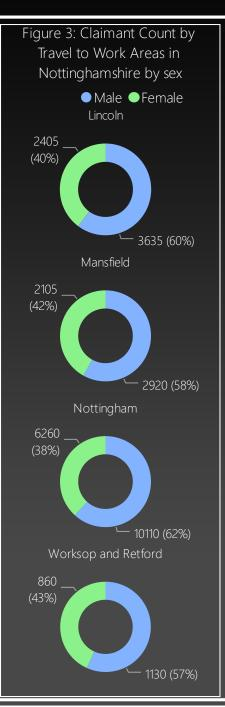


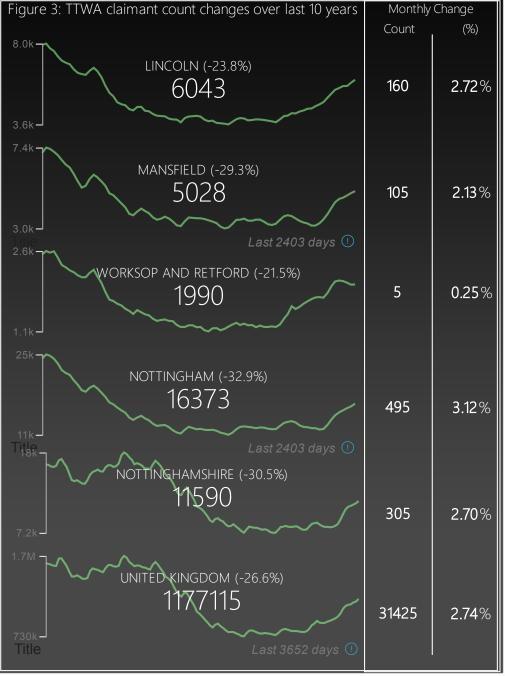
Nottinghamshire County Council

Claimants by Travel To Work Areas

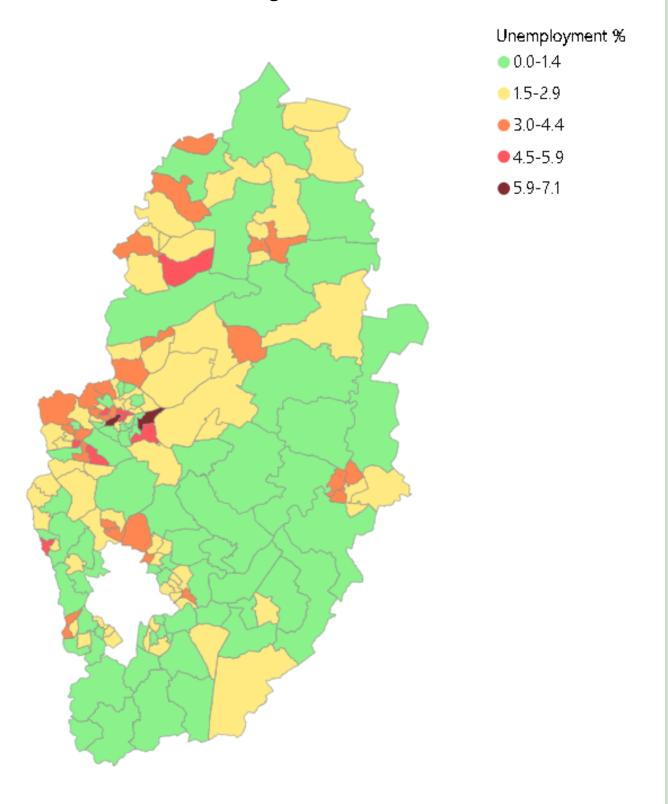












** PERSONS ** NOTTINGHAMSHIRE WARD UNEMPLOYMENT ESTIMATES - AUGUST 2019 WARD RATES RANKED IN DESCENDING ORDER

District	Ward	Number	EST. %
Mansfield	Oak Tree	131	6.8
Mansfield	Portland	131	6.6
Mansfield	Newgate	131	6
Broxtowe	Eastwood St Mary's	165	5.5
Ashfield	Leamington	140	5.2
Mansfield	Broomhill	115	5.1
Mansfield	Carr Bank	120	5.1
Mansfield	Ransom Wood	105	5.1
Ashfield	Abbey Hill	104	4.9
Bassetlaw	Worksop South East	269	4.8
Mansfield	Ladybrook	119	4.7
Ashfield	Carsic	119	4.6
Bassetlaw	Harworth	219	4.4
Gedling	Netherfield	164	4.3
Newark and Sherwood	Bridge	219	4.3
Mansfield	Woodhouse	94	4.2
Newark and Sherwood	Castle	99	4.2
Ashfield	Central & New Cross	224	4.1
Ashfield	Summit	189	4
Bassetlaw	Langold	63	3.8
Mansfield	Woodlands	68	3.8
Newark and Sherwood	Devon	233	3.8
Gedling	Daybrook	153	3.7
Mansfield	Penniment	68	3.7
Broxtowe	Stapleford North	108	3.6
Mansfield	Bull Farm and Pleasley Hill	83	3.6
Ashfield	Hucknall South	178	3.5
Ashfield	Stanton Hill & Teversal	73	3.5
Newark and Sherwood	Boughton	73	3.5
Ashfield	Hucknall Central	158	3.4
Bassetlaw	Worksop North West	183	3.4
Bassetlaw	East Retford East	138	3.3
Gedling	Bestwood St Albans	123	3.3
Bassetlaw	Worksop South	133	3
Broxtowe	Eastwood Hilltop	103	3
Gedling	Carlton	108	3
Gedling	Ernehale	118	3
Ashfield	Hucknall West	167	2.9
Bassetlaw	East Retford West	102	2.9
Broxtowe	Kimberley	122	2.9
Broxtowe	Stapleford South East	92	2.9
Mansfield	Brick Kiln	62	2.9
Mansfield	Market Warsop	67	2.9
Newark and Sherwood	Ollerton	157	2.9
Bassetlaw	Worksop East	107	2.8
Mansfield	Netherfield	47	2.8
Mansfield	Peafields	52	2.8

Mansfield	Racecourse	62	2.8
Ashfield	Huthwaite & Brierley	127	2.7
Ashfield	Jacksdale	62	2.7
Ashfield	Selston	102	2.7
Bassetlaw	East Retford South	82	2.7
Broxtowe	Stapleford South West	102	2.7
Gedling	Carlton Hill	162	2.7
Mansfield	Meden	42	2.7
Bassetlaw	Worksop North East	92	2.6
Ashfield	Kirkby Cross & Portland	67	2.5
Broxtowe	Beeston North	107	2.5
Gedling	Coppice	97	2.5
Gedling	Phoenix	92	2.5
Ashfield	Hucknall North	157	2.4
Bassetlaw	Carlton	77	2.4
Gedling	Cavendish	77	2.4
Gedling	Redhill	87	2.4
Newark and Sherwood	Beacon	142	2.4
Ashfield	Skegby	97	2.3
Bassetlaw	East Retford North	87	2.3
Broxtowe	Chilwell West	117	2.3
Gedling	Colwick	47	2.3
Mansfield	Abbott	32	2.3
Mansfield	Park Hall	47	2.3
Mansfield	Sandhurst	47	2.3
Mansfield	Yeoman Hill	57	2.3
Newark and Sherwood	Balderton South	72	2.3
Broxtowe	Beeston Rylands	72	2.2
Mansfield	Kingsway	42	2.2
Newark and Sherwood	Rainworth South & Blidworth	82	2.2
Ashfield	St Mary's	52	2.2
Broxtowe	Brinsley	32	2.1
Mansfield	Warsop Carrs	52	2.1
Broxtowe	Beeston Central	87	2.1
		92	
Rushcliffe	Cotgrave Edwalton		2
Rushcliffe		47	2
Ashfield	Kingsway	36	1.9
Bassetlaw	Beckingham	26	1.9
Bassetlaw	Misterton	31	1.9
Mansfield	Sherwood	41	1.9
Rushcliffe	Lutterell	66	1.9
Bassetlaw	Clayworth	21	1.8
Mansfield	Newlands	36	1.8
Newark and Sherwood	Rainworth North & Rufford	76	1.8
Rushcliffe	Nevile & Langar	26	1.8
Ashfield	Annesley & Kirkby Woodhouse	81	1.7
Ashfield	Ashfields	46	1.7
Newark and Sherwood	Balderton North & Coddington	71	1.7
Newark and Sherwood	Edwinstowe & Clipstone	111	1.7
Rushcliffe	Bingham East	51	1.7
Bassetlaw	Ranskill	21	1.6

Describerry	Tourished and Treest	44	1.6
Bassetlaw	Tuxford and Trent	41	1.6
Broxtowe	Greatie	61	1.6
Gedling	Gedling	66	1.6
Gedling Mansfield	Newstead Abbey	76	1.6
	Maun Valley	31	1.6
Newark and Sherwood	Bilsthorpe	36	1.6
Rushcliffe	Bingham West	51	1.6
Rushcliffe	Trent Bridge Welbeck	76	1.6
Bassetlaw		16	1.5
Bassetlaw	Worksop North	91	1.5
Broxtowe	Eastwood Hall	21	1.5
Gedling	Calverton	76 76	1.5
Gedling	Porchester	76	1.5
Rushcliffe	Radcliffe on Trent	66	1.5
Ashfield	The Dales	26	1.4
Mansfield	Eakring	26	1.4
Mansfield	Manor	21	1.4
Rushcliffe	Ruddington	66	1.4
Bassetlaw	Rampton	21	1.3
Broxtowe	Attenborough & Chilwell East	56	1.3
Broxtowe	Beeston West	46	1.3
Gedling	Plains	61	1.3
Gedling	Woodthorpe	51	1.3
Newark and Sherwood	Farndon & Fernwood	51	1.3
Rushcliffe	Lady Bay	51	1.3
Ashfield	Sutton Junction & Harlow Wood	31	1.2
Broxtowe	Awsworth, Cossall & Trowell	36	1.2
Broxtowe	Nuthall East & Strelley	41	1.2
Mansfield	Kings Walk	26	1.2
Newark and Sherwood	Collingham	36	1.2
Ashfield	Larwood	26	1.1
Broxtowe	Watnall & Nuthall West	31	1.1
Mansfield	Grange Farm	21	1.1
Mansfield	Holly	26	1.1
Mansfield	Ling Forest	16	1.1
Rushcliffe	Cropwell	16	1.1
Rushcliffe	Keyworth & Wolds	51	1.1
Rushcliffe	Leake	51	1.1
Ashfield	Underwood	21	1
Bassetlaw	Blyth	16	1
Bassetlaw	Everton	16	1
Bassetlaw	Sturton	16	1
Bassetlaw	Sutton	21	1
Broxtowe	Bramcote	41	1
Mansfield	Oakham	16	1
Newark and Sherwood	Farnsfield	16	1
Newark and Sherwood	Southwell	51	1
Rushcliffe	Gamston North	16	1
Mansfield	Lindhurst	15	0.9
Rushcliffe	Abbey	30	0.9
Rushcliffe	East Bridgford	15	0.9

Rushcliffe	Gotham	15	0.9
Rushcliffe	Musters	30	0.9
Gedling	Dumbles	10	0.8
Gedling	Trent Valley	25	0.8
Mansfield	Berry Hill	10	0.8
Mansfield	Hornby	10	0.8
Newark and Sherwood	Muskham	15	0.8
Newark and Sherwood	Sutton-on-Trent	15	0.8
Rushcliffe	Sutton Bonington	10	0.8
Rushcliffe	Thoroton	15	0.8
Bassetlaw	East Markham	10	0.7
Newark and Sherwood	Lowdham	15	0.7
Newark and Sherwood	Trent	10	0.7
Rushcliffe	Compton Acres	25	0.7
Rushcliffe	Cranmer	15	0.7
Rushcliffe	Gamston South	15	0.7
Newark and Sherwood	Dover Beck	10	0.6
Broxtowe	Toton & Chilwell Meadows	30	0.5
Rushcliffe	Tollerton	5	0.4
Rushcliffe	Bunny	0	